

COUNTY OF LOS ANGELES

DEPARTMENT OF PUBLIC WORKS

"To Enrich Lives Through Effective and Caring Service"

900 SOUTH FREMONT AVENUE ALHAMBRA, CALIFORNIA 91803-1331 Telephone: (626) 458-5100 http://dpw.lacounty.gov

ADDRESS ALL CORRESPONDENCE TO: P.O. BOX 1460 ALHAMBRA, CALIFORNIA 91802-1460

June 06, 2012

The Honorable Board of Supervisors County of Los Angeles 383 Kenneth Hahn Hall of Administration 500 West Temple Street Los Angeles, California 90012

Dear Supervisors:

ADOPTED

BOARD OF SUPERVISORS COUNTY OF LOS ANGELES

67

June 6. 2012

SACHI A. HAMAI EXECUTIVE OFFICER

LOS ANGELES COUNTY WATERWORKS DISTRICT NO. 40, ANTELOPE VALLEY ANNEXATIONS 40-144 (4-206), 40-145 (4-207), 40-146 (4-208), AND 40-147 (4-209) RESOLUTION OF APPLICATION TO INITIATE PROCEEDINGS (SUPERVISORIAL DISTRICT 5)

(3 VOTES)

SUBJECT

This action is to adopt a resolution of application for authorization to initiate proceedings with the Local Agency Formation Commission for Los Angeles County and file the required application to annex specific parcels into the Los Angeles County Waterworks District No. 40, Antelope Valley.

IT IS RECOMMENDED THAT YOUR BOARD ACTING AS THE GOVERNING BODY OF THE LOS ANGELES COUNTY WATERWORKS DISTRICT NO. 40, ANTELOPE VALLEY:

- 1. Find that this action is categorically exempt from the California Environmental Quality Act.
- 2. Adopt the resolution to request the initiation of proceedings before the Local Agency Formation Commission for Los Angeles County for the annexation of subject parcels to the Los Angeles County Waterworks District No. 40, Antelope Valley.
- 3. Approve and authorize the Director of Public Works or her designee to file with the Local Agency Formation Commission for Los Angeles County the required application to annex subject parcels to the Los Angeles County Waterworks District No. 40, Antelope Valley, and take any other steps necessary to assist the Local Agency Formation Commission for Los Angeles County in processing the application for annexation.

PURPOSE/JUSTIFICATION OF RECOMMENDED ACTION

This recommended action is for your Board to adopt the enclosed Resolution of Application to Initiate Proceedings (Resolution) requesting the Local Agency Formation Commission for Los Angeles County (LAFCO) to initiate proceedings for the annexation of territory shown on the enclosed Exhibits into the Los Angeles County Waterworks District No. 40, Antelope Valley (District).

LAFCO requires a Board-adopted Resolution to initiate proceedings for such a change of organization and the filing of an application.

<u>Implementation of Strategic Plan Goals</u>

The Countywide Strategic Plan directs the provision of Operational Effectiveness (Goal 1) and Fiscal Sustainability (Goal 2) by collecting the applicable tax revenue to provide effective and efficient delivery of water to customers within the annexed area.

FISCAL IMPACT/FINANCING

The District is requesting the proposed annexations and will pay all required fees associated with these annexations.

FACTS AND PROVISIONS/LEGAL REQUIREMENTS

The boundaries of the proposed annexations have been reviewed and approved by the Department of Public Works and the County Assessor. The enclosed Resolution requesting LAFCO to initiate proceedings for the change of organization has been approved by County Counsel as to form. Copies of the diagram showing the boundaries of the annexation territories are included with the Resolution.

ENVIRONMENTAL DOCUMENTATION

The affected parcels contain existing private structures developed to the density allowed by the current zoning and therefore, the proposed annexation is exempt from the California Environmental Quality Act (CEQA) pursuant to Article 19, Section 15319, Class 19(a) of the 2012 CEQA Statutes and Guidelines.

IMPACT ON CURRENT SERVICES (OR PROJECTS)

There will be no negative impact on current County services or projects during the performance of the recommended action.

The Honorable Board of Supervisors 6/6/2012 Page 3

CONCLUSION

Please return one adopted copy of this letter and one signed original of the Resolution to LAFCO; one adopted copy of this letter and one signed original of the Resolution to the Department of Public Works, Waterworks Division; and one adopted copy of this letter and one signed original of the Resolution to the County Assessor.

Respectfully submitted,

GAIL FARBER

Director

GF:AA:ea

Enclosures

C: Assessor
 Auditor-Controller
 Chief Executive Office (Rita Robinson)
 County Counsel
 Executive Office

Hail Farher

Local Agency Formation Commission

RESOLUTION OF APPLICATION TO INITIATE PROCEEDINGS BY THE LOS ANGELES COUNTY WATERWORKS DISTRICT NO. 40, ANTELOPE VALLEY, REQUESTING THE LOCAL AGENCY FORMATION COMMISSION TO INITIATE PROCEEDINGS FOR THE ANNEXATION OF TERRITORY DESIGNATED AS ANNEXATIONS 40-144 (4-206), 40-145 (4-207), 40-146 (4-208), AND 40-147 (4-209)

BE IT RESOLVED by the Board of Supervisors of the County of Los Angeles as the governing body of the Los Angeles County Waterworks District No. 40, Antelope Valley (District), that:

WHEREAS, the District desires to initiate proceedings pursuant to the Cortese-Knox-Hertzberg Local Government Reorganization Act of 2000, commencing with Section 56000 of the California Government Code, for a change of organization that would annex territory to the District; and

WHEREAS, these annexations are being proposed based upon a Resolution of Application to Initiate Proceedings for each annexation filed by the District on behalf of the District; and

WHEREAS, the territories proposed to be annexed are inhabited; and

WHEREAS, the boundaries of the proposed areas are described in the legal descriptions, and depicted on the corresponding maps, Exhibits A and B, respectively, for each annexation, which by this reference are incorporated herein; and

WHEREAS, the proposed annexation is exempt from the California Environmental Quality Act (CEQA) pursuant to Article 19, Section 15319, Class 19(a) of the 2012 CEQA Statutes and Guidelines:

NOW, THEREFORE, BE IT RESOLVED by the Board of Supervisors of the County of Los Angeles, acting as the governing body of the District, that:

- 1. Application and a proposal is hereby made to the Local Agency Formation Commission of Los Angeles County for a change of organization as follows:
 - a. This proposal is made pursuant to the Cortese-Knox-Hertzberg Local Government Reorganization Act of 2000 commencing with Section 56000, Government Code, State of California.
 - b. The nature of the proposed change of organization is the annexation of the territory to the District.
 - c. The territories proposed to be annexed are inhabited and their boundaries are described and depicted in Exhibits "A" and "B," respectively for each of the annexation areas, and are attached hereto.

- d. The territories proposed to be annexed are inhabited and their boundaries are described and depicted in Exhibits "A" and "B," respectively for each of the annexation areas, and are attached hereto.
- e. It is desired that the proposed annexations provide for and be made subject to the following terms and conditions:
 - i. The annexed territories shall be subject to the payment of such service charges, assessments, or taxes as the District may legally impose.
 - ii. The Board of Supervisors shall be the governing body of the District.
 - iii. Any taxes, fees, charges, or assessments for the District may be collected by the County of Los Angeles Tax Collector in the same manner as ad valorem property taxes or as otherwise allowed by law.
- f. The reason for this proposal is as follows:
 - i. The properties, officially designated as Tract Nos. 44025, 45743, 46460, 46723, 46818, 47013, 49146, 49864, 49864-1, 49864-5, 49601, 49601-2, 51457, 52489, 54201, 54202, 54285, 60331, 60336, and 60782, and the parcels designated as Assessor Parcel Nos. 3114-011-906 and 3114-011-907, have been receiving water services of the District without having been formally annexed into the District. This action will update the District boundaries so that these Tracts are properly identified as being within the District.
- 2. This Resolution of Application to Initiate Proceedings is hereby adopted and approved by the Board of Supervisors, and the Local Agency Formation Commission of Los Angeles County is hereby requested to initiate proceedings for the annexation of territory as authorized and in the manner provided by the Cortese-Knox-Hertzberg Local Government Reorganization Act of 2000.

//

//

//

//

//

The foregoing Resolution was adopted on the 6th day of June, 2012, by the Board of Supervisors of the County of Los Angeles as the governing body of the Los Angeles County Waterworks District No. 40, Antelope Valley.



SACHI A. HAMAI Executive Officer of the Board of Supervisors of the County of Los Angeles

Ву

Deputy

APPROVED AS TO FORM:

JOHN F. KRATTLI Acting County Counsel

MICHAEL MOORE

Principal Deputy County Counsel

EXHIBIT "A"

LEGAL DESCRIPTION

Annexation 2012-09 (40-144/4-206) to

Los Angeles County Waterworks District No. 40 **Antelope Valley**

PARCEL 1

All that certain real property, situate in a portion of Section 24, Township 7 North,

Range 13 West, S.B.M., in the County of Los Angeles, State of California, lying within

the following described boundaries:

Beginning at the northwest corner of the southeast quarter of the northeast

quarter of said Section 24, said corner having California State Plane Coordinates,

NAD 83, of N 2071998, E 6499769, said corner being an angle point in the boundary of

Los Angeles County Waterworks District No. 40, as same existed on March 7, 2012;

thence along said boundary the following courses:

(L1) South 89°52'34" East 1320.55 feet,

(L2) South 00°24'15" East 606.13 feet,

(L3) South 89°35'45" West 203.58 feet,

(L4) South 00°24'15" East 56.61 feet,

(L5) North 89°49'14" West 1116.72 feet, and

(L6) North 00°25'32" West 663.18 feet to the point of beginning.

Containing: 19.84± acres

All that certain real property, situate in a portion of Section 18, Township 7 North,

Range 12 West, S.B.M., in the County of Los Angeles, State of California, lying within

the following described boundaries:

Beginning at the intersection of the easterly line of Tract No. 60336, as shown on

map filed in Book 1306, pages 1 to 5, inclusive, of Maps, in the office of the Registrar-

Recorder/County Clerk of said county, and the centerline of Avenue J, as said

centerline is shown on said map, said intersection having California State Plane

Coordinates, NAD 83, of N 2073319, E 6503111, said intersection also being a point in

the boundary of Los Angeles County Waterworks District No. 40, as same existed on

March 22, 2012; thence along said boundary the following courses:

(L1) South 89°50'40" West 1344.52 feet,

(L2) North 00°25'26" West 1336.74 feet, and

(L3) North 89°52'33" East 1345.65 feet to the northeasterly corner of said tract; thence

along the above-mentioned easterly line,

(L4) South 00°22'32" East 1336.00 feet to the point of beginning.

Containing: 41.25± acres

All that certain real property, situate in a portion of Section 18, Township 7 North,

Range 12 West, S.B.M., in the County of Los Angeles, State of California, lying within

the following described boundaries:

Beginning at the intersection of the centerline of 30th Street West, as said

centerline is shown on map of Tract No. 54202, filed in Book 1288, pages 5 to 13,

inclusive, of Maps, in the office of the Registrar-Recorder/County Clerk of said county,

and the centerline of Newgrove Street, as said last-mentioned center line is shown on

said map, said intersection having California State Plane Coordinates, NAD 83, of

N 2074706, E 6506412, said intersection also being a point in the boundary of Los

Angeles County Waterworks District No. 40, as same existed on March 7, 2012; thence

along said centerline of Newgrove Street the following courses and curves,

(L1) North 89°59'37" West 89.00 feet to the beginning of a tangent curve concave to the

south and having a radius of 390.00 feet,

(C1) westerly along said curve through a central angle of 15°07'51", an arc distance of

102.99 feet,

(L2) South 74°57'05" West 110.20 feet to the beginning of a tangent curve concave to

the north and having a radius of 390.00 feet,

(C2) westerly along said last-mentioned curve through a central angle of 15°00'54", an

arc distance of 102.20 feet to the southerly line of said tract; thence along said

southerly line and continuing along said boundary of Los Angeles County

Waterworks District No. 40 the following courses and curves:

(L3) South 89°57'59" West 263.04 feet,

(L4) South 89°58'59" West 660.94 feet,

(L5) North 0°03'34" West 1335.00 feet,

(L6) South 89°59'37" East 1325.46 feet, and

(L7) South 0°04'56" West 1279.02 feet to the point of beginning.

Containing: 40.29± acres

All that certain real property, situate in a portion of Section 5, Township 7 North, Range 12 West, S.B.M., in the City of Lancaster, County of Los Angeles, State of California, lying within the following described boundaries:

Beginning at the intersection of the south line of said Section 5 and the southerly prolongation of the westerly line of that easement reserved for public road, highway, and utility purposes, adjacent to PARCEL A, as described in deed recorded on March 10, 2000, as Document No. 00-0362953, of Official Records, in the office of the Registrar-Recorder/County Clerk of said county, said intersection having California State Plane Coordinates, NAD 83, of N2083987, E6507774; thence along said southerly prolongation and said westerly line,

- (L1) North 00°04'59" West 118.83 feet to the northerly terminus of said westerly line; thence along the generally westerly boundary of said PARCEL A the following courses and curves:
- (L2) North 89°55'01" East 54.00 feet to the southerly terminus of a non-tangent curve concave easterly and having a radius of 915.69 feet, a radial of said curve to said southerly terminus bears North 88°35'16" West,
- (C1) northerly along said curve through a central angle of 10°37'01", an arc distance of 169.68 feet to the beginning of a reverse curve concave westerly and having a radius of 1091.69 feet,
- (C2) northerly along said last-mentioned curve through a central angle of 12°39'36", an arc distance of 241.22 feet,
- (L3) North 00°37'51" West 235.00 feet, and
- (L4) North 89°55'01" East 146.85 feet; thence through the northwesterly corner of said PARCEL A,
- (L5) North 00°37'51" West 1861.07 feet to the north line of the south half of said Section 5; thence along said north line,
- (L6) North 89°50'06" East 2370.03 feet to the generally westerly boundary of that parcel of land described in deed to the STATE OF CALIFORNIA, recorded on June 26,

1967, as Document No. 427, of said Official Records; thence along said last-mentioned boundary the following courses:

- (L7) South 00°16'07" East 632.12 feet,
- (L8) South 00°28'45" East 187.86 feet,
- (L9) South 74°31'15" West 295.44 feet,
- (L10) South 15°28'45" East 340.00 feet,
- (L11) North 74°31'15" East 230.22 feet,
- (L12) South 04°06'19" West 500.45 feet,
- (L13) South 18°15'15" West 242.87 feet,
- (L14) South 31°06'19" West 490.69 feet,
- (L15) South 06°06'46" West 259.10 feet, and
- (L16) South 00°11'36" East 50.00 feet to said south line of Section 5; thence along said south line,
- (L17) South 89°48'24" West 910.11 feet and
- (L18) South 89°48'25" West 1320.83 feet to the point of beginning.

Containing: 138.47± acres

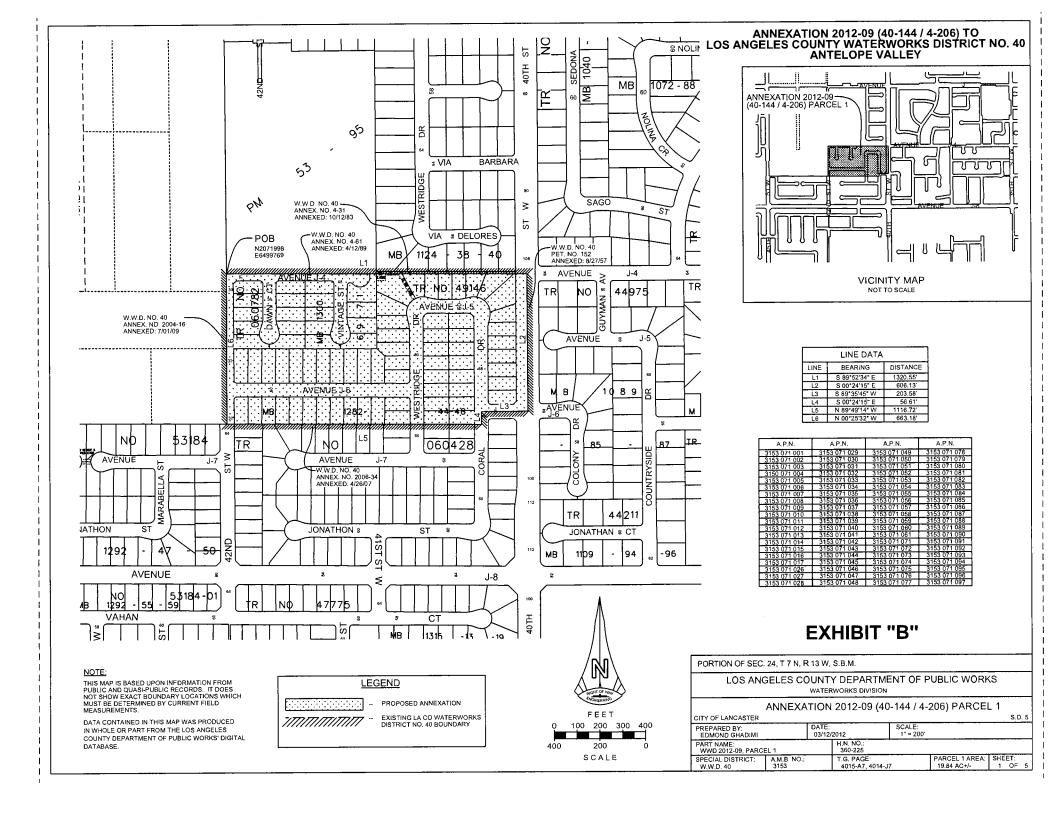
Total annexation area for Parcels 1 through 4: 239.85± acres

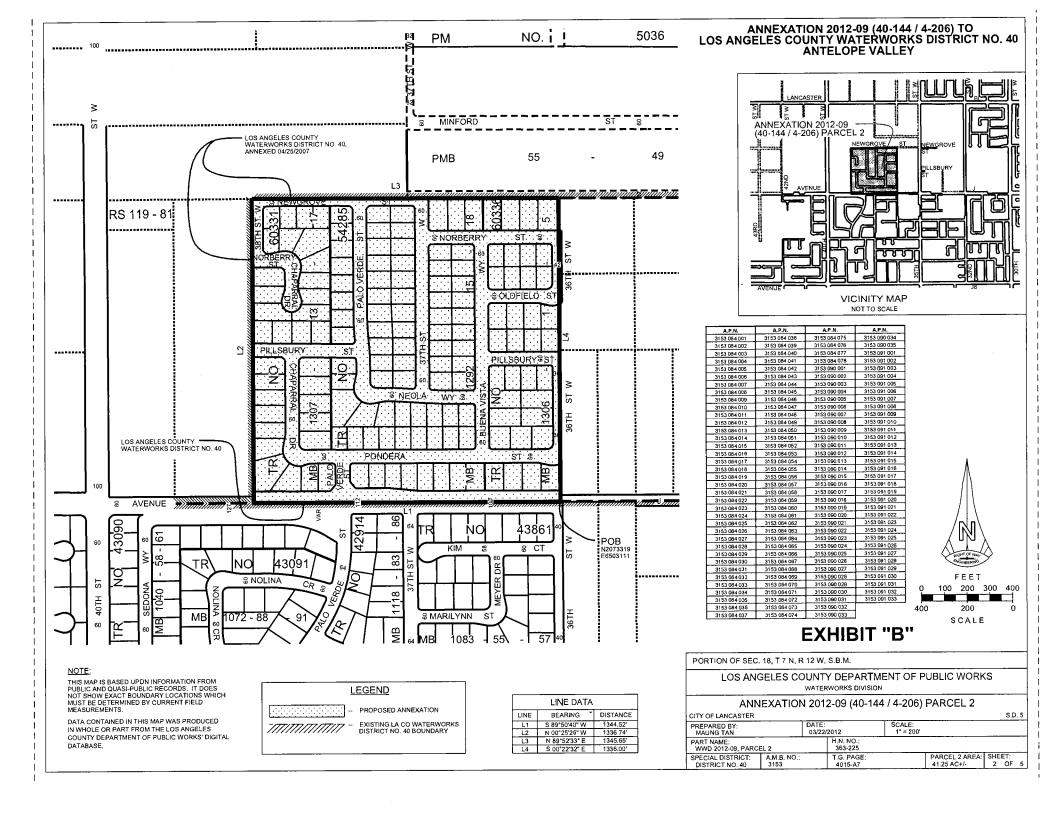
For assessment purposes only. This description of land is not a legal property description as defined in the Subdivision Map Act and may not be used as the basis for an offer for sale of the land described.

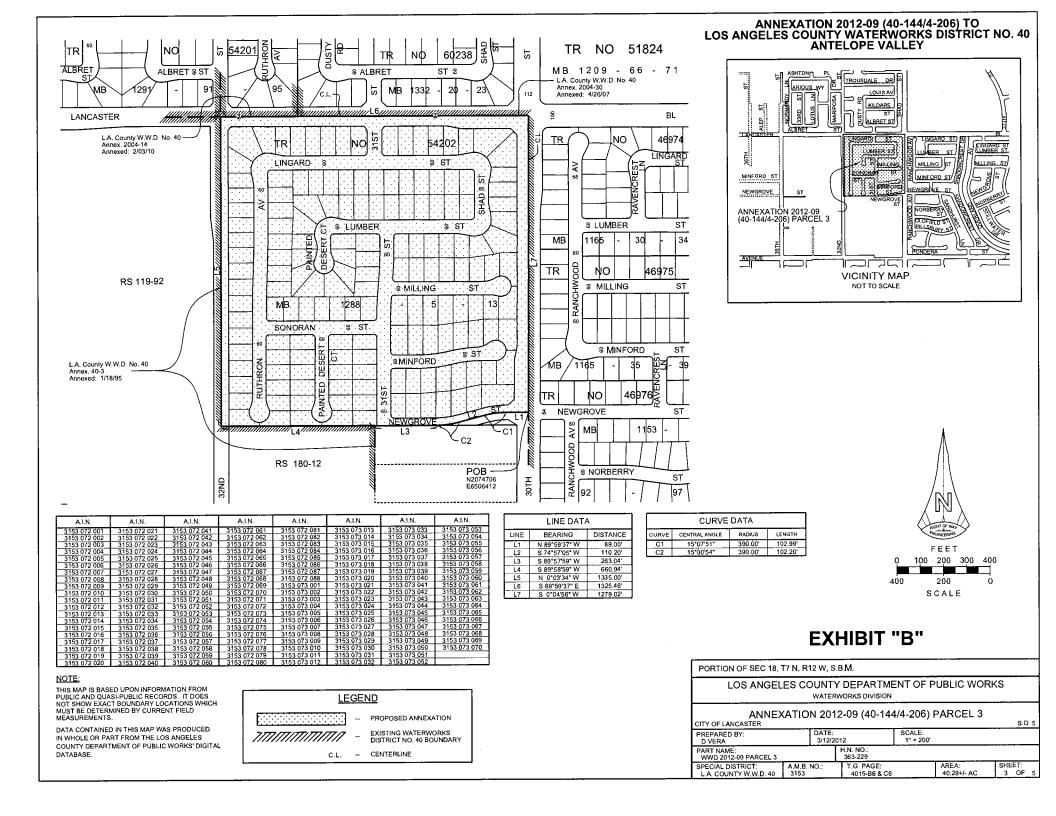


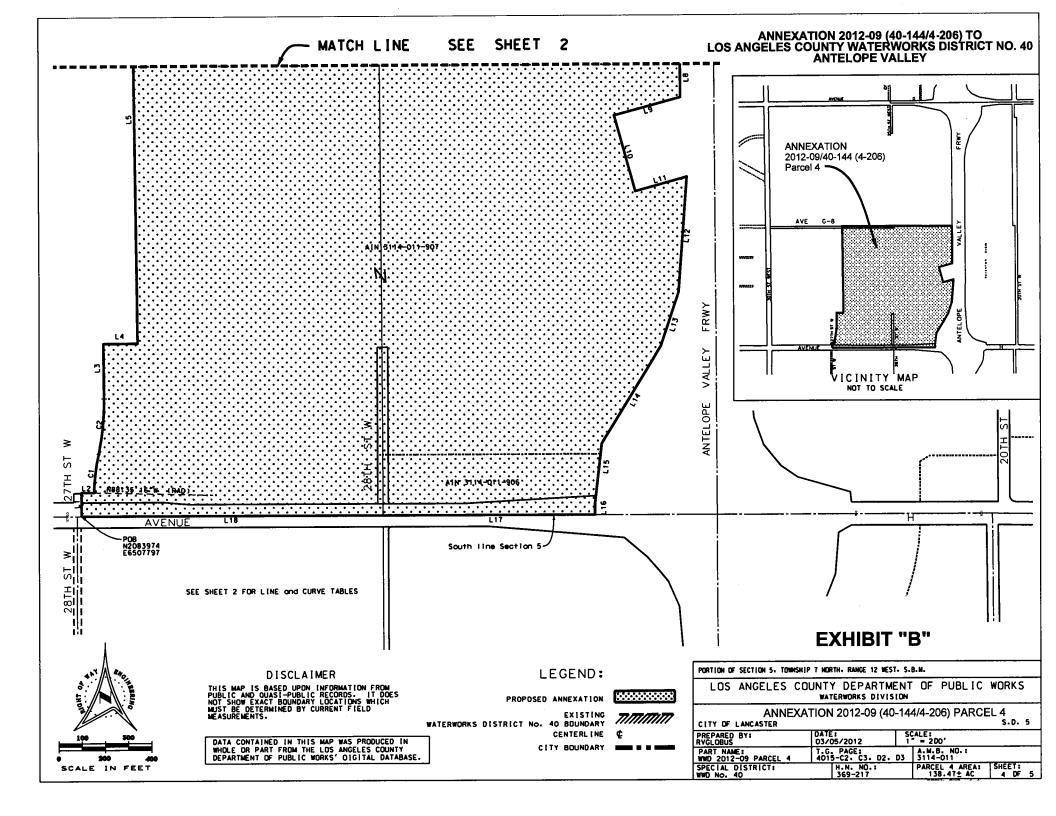
By LICENSED LAND SURVEYOR Los Angeles County Department of Public Works

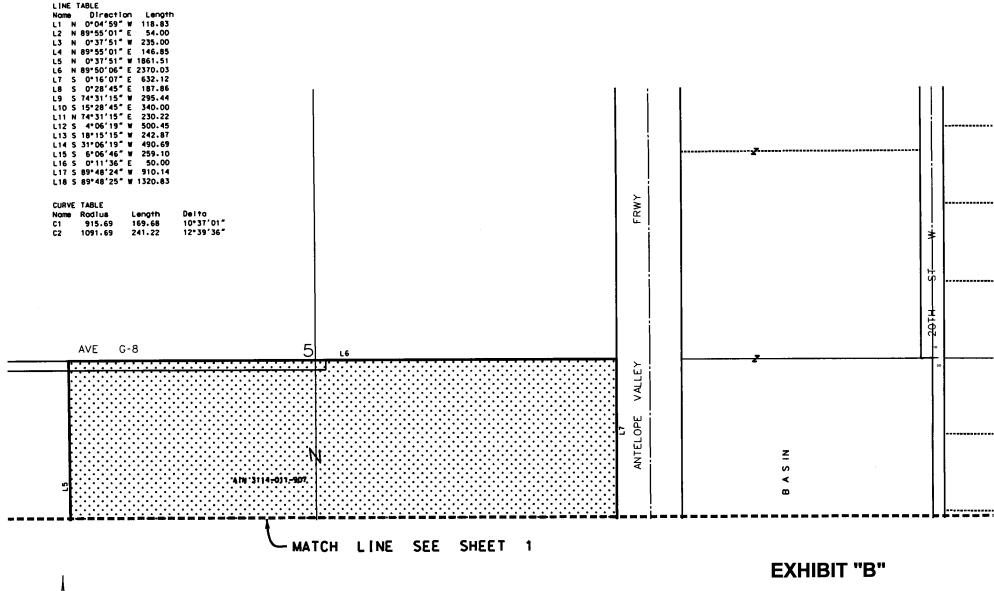
Dated MATCH 21 , ZOIZ













DISCLAIMER

THIS MAP IS BASED UPON INFORMATION FROM PUBLIC AND QUASI-PUBLIC RECORDS. IT DDES NOT SHOW EXACT BOUNDARY LOCATIONS WHICH MUST BE DETERMINED BY CURRENT FIELD MEASUREMENTS.

DATA CONTAINED IN THIS MAP WAS PRODUCED IN

WHOLE OR PART FROM THE LOS ANGELES COUNTY DEPARTMENT OF PUBLIC WORKS' DIGITAL DATABASE.

LEGEND:

PROPOSED ANNEXATION

EXISTING WATERWORKS DISTRICT NO. 40 BOUNDARY

CENTERLINE C

CITY BOUNDARY

PORTION OF SECTION 5. TOWNSHIP 7 NORTH. RANGE 12 WEST. S.B.M. LOS ANGELES COUNTY DEPARTMENT OF PUBLIC WORKS WATERWORKS DIVISION ANNEYATION 2012 00 (40 144/4 206) DARCEL 4

ANNEXA I	ANNEXATION 2012-09 (40-144/4-206) PARCEL 4 Ancaster			5	
 	DATE:	SCALE			-

PREPARED BY: RVGLOBUS 03/05/2012 1 = 200' PART NAME: WWD 2012-09 PARCEL 4 T.G. PAGE: 4015-C2- C3- D2- D3 A.M.B. NO.: 3114-D11 PARCEL 4 AREA: 138.47± AC SPECIAL DISTRICT: H.N. NO.: SHEET 5 OF 5 369-217

EXHIBIT "A" LEGAL DESCRIPTION Annexation 2012-10 (40-145/4-207) to Los Angeles County Waterworks District No. 40 Antelope Valley

All that certain real property, situate in a portion of Section 11, Township 6 North, Range 13 West, S.B.M., in the County of Los Angeles, State of California, lying within the following described boundaries:

Beginning at the northwesterly corner of Tract No. 52489, as shown on map filed in Book 1291, pages 66, 67 and 68, of Maps, in the office of the Registrar-Recorder/County Clerk of said county, said corner having California State Plane Coordinates, NAD 83, of N 2050066, E 6493211, said corner also being an angle point in the boundary of Los Angeles County Waterworks District No. 40, as same existed on March 22, 2012; thence along said boundary the following courses:

- (L1) South 89°36'04" East 661.16 feet,
- (L2) South 0°08'07" East 657.60 feet,
- (L3) North 89°31'55" West 664.86 feet, and
- (L4) North 0°11'13" East 656.77 feet to the point of beginning.

Containing: 10.00± acres

For assessment purposes only. This description of land is not a legal property description as defined in the Subdivision Map Act and may not be used as the basis for an offer for sale of the land described.



APPROVED AS TO DESCRIPTION

By LICENSED LAND SURVEYOR

Los Angeles County Department of Public Works

Dated APRIC 3 , 2017

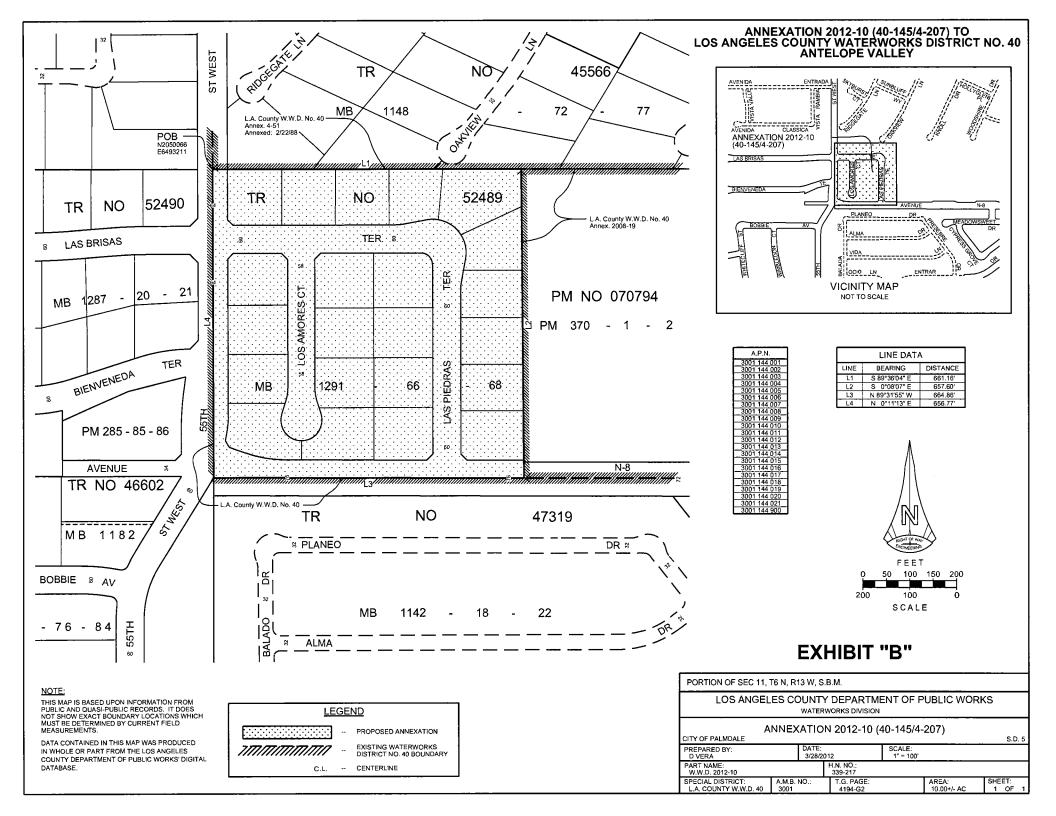


EXHIBIT "A"

LEGAL DESCRIPTION

Annexation 2012-11 (40-146/4-208) Los Angeles County Waterworks District No. 40

Antelope Valley

PARCEL 1

All that certain real property, situated in a portion of Section 20, Township 6

North, Range 12 West, S.B.M., in the County of Los Angeles, State of California, lying

within the following described boundaries:

Beginning at the southeast corner of the northeast quarter of the northwest

guarter of said Section 20, said corner having California State Plane Coordinates, NAD

83, of N 2040078, E 6509244, said corner also being an angle point in the boundary of

Waterworks District No. 40, as same existed on April 1, 2012; thence along said

boundary,

(L1) North 88°57'08" West 1327.01 feet to the southwesterly corner of Tract No. 45743,

as shown on map filed in Book 1140, pages 16 to 20, inclusive, of Maps, in the office of

the Registrar-Recorder/County Clerk of said county; thence along the westerly line of

said tract,

(L2) North 0°06'08" West 669.40 feet to the northwesterly corner of said tract; thence

along said boundary of Waterworks District No. 40, the following courses:

(L3) South 88°54'42" East 1328.22 feet and

(L4) South 0°00'01" East 668.43 feet to the point of beginning.

Containing: 20.38± Acres

All that certain real property, situated in a portion of Section 29, Township 6 North, Range 12 West, S.B.M., in the County of Los Angeles, State of California, lying within the following described boundaries:

Beginning at the intersection of the existing centerline of Elizabeth Lake Road, as shown on map of Tract No. 51457, filed in Book 1240, pages 7 to 17, inclusive, of Maps, in the office of the Registrar-Recorder/County Clerk of said county, and the westerly line of the northeast quarter of said Section 29, said intersection having California State Plane Coordinates, NAD 83, of N 2034903, E 6509321, said intersection also being a point in the boundary of Los Angeles County Waterworks District No. 40, as same existed on April 16, 2012; thence along said centerline the following courses and curves:

- (L1) North 40°55'33" East 468.06 feet to the beginning of a tangent curve concave to the southeast and having a radius of 500 feet,
- (C1) northeasterly along said curve through a central angle of 34°19'25", an arc distance of 299.53 feet,
- (L2) North 75°14'58" East 585.29 feet to the beginning of a tangent curve concave to the northwest and having a radius of 1000 feet,
- (C2) northeasterly along said last-mentioned curve through a central angle of 18°36'40", an arc distance of 323.40 feet,
- (L3) North 56°38'18" East 532.73 feet to the beginning of a tangent curve concave to the south and having a radius of 500 feet,
- (C3) easterly along said last-mentioned curve through a central angle of 33°07'30", an arc distance of 289.07 feet, and
- (L4) North 89°45'48" East 496.14 feet to the northerly prolongation of the easterly line of said tract; thence along said last-mentioned prolongation and continuing along the boundary of said tract the following courses and curves:
- (L5) North 00°54'52" West 1328.84 feet,

- (L6) South 89°53'28" East 37.38 feet to the beginning of a tangent curve concave to the south and having a radius of 88 feet,
- (C4) westerly along said last-mentioned curve through a central angle of 10°39'09", an arc distance of 16.36 feet,
- (L7) South 79°27'23" West 50.00 feet to the beginning of a tangent curve concave to the northeast and having a radius of 72 feet,
- (C5) northwesterly along said last-mentioned curve through a central angle of 71°39'10", an arc distance of 90.04 feet,
- (L8) South 86°06'19" West 247.05 feet,
- (L9) North 03°53'53" West 63.10 feet to the easterly terminus of a non-tangent curve concave to the north and having a radius of 72 feet, a radial of said last mentioned curve to said terminus bears South 22°26'17" East,
- (C6) westerly along said last-mentioned curve through a central angle of 32°10'34", an arc distance of 40.43 feet,
- (L10) North 80°15'43" West 50.00 feet to the beginning of a tangent curve concave to the south and having a radius of 88 feet,
- (C7) westerly along said last-mentioned curve through a central angle of 10°39'09", an arc distance of 16.36 feet,
- (L11) South 89°05'08" West 67.88 feet to the beginning of a tangent curve concave to the south and having a radius of 88 feet,
- (C8) westerly along said last-mentioned curve through a central angle of 10°39'09", an arc distance of 16.36 feet,
- (L12) South 78°25'59" West 50.00 feet to the beginning of a tangent curve concave to the north and having a radius of 72 feet,
- (C9) westerly along said last-mentioned curve through a central angle of 31°17'07", an arc distance of 39.31 feet,
- (L13) South 03°53'53" East 77.10 feet,
- (L14) South 86°06'19" West 288.12 feet,
- (L15) North 03°53'53" West 69.65 feet to the easterly terminus of a non-tangent curve concave to the north and having a radius of 72 feet, a radial of said last mentioned curve to said last mentioned terminus bears South19°50'29"East,

- (C10) westerly along said last-mentioned curve through a central angle of 29°34'46", an arc distance of 37.17 feet,
- (L16) North 80°15'43" West 50.00 feet to the beginning of a tangent curve concave to the south and having a radius of 88 feet,
- (C11) westerly along said last-mentioned curve through a central angle of 10°39'09", an arc distance of 16.36 feet,
- (L17) South 89°05'08" West 68.51 feet to the beginning of a tangent curve concave to the south and having a radius of 88 feet,
- (C12) westerly along said last-mentioned curve through a central angle of 10°39'09", an arc distance of 16.36 feet,
- (L18) South 78°25'59" West 50.00 feet to the beginning of a tangent curve concave to the north and having a radius of 72 feet,
- (C13) westerly along said last-mentioned curve through a central angle of 05°09'43", an arc distance of 6.49 feet,
- (L19) South 03°53'53" East 78.69 feet,
- (L20) South 86°06'19" West 326.54 feet,
- (L21) North 03°53'53" West 46.15 feet to the easterly terminus of a non-tangent curve concave to the north and having a radius of 72 feet, a radial of said last mentioned curve to said last mentioned terminus bears South 26°30'32" East,
- (C14) westerly along said last-mentioned curve through a central angle of 36°14'50", an arc distance of 45.55 feet.
- (L22) North 80°15'43" West 50.00 feet to the beginning of a tangent curve concave to the south and having a radius of 88 feet,
- (C15) westerly along said last-mentioned curve through a central angle of 10°39'09", an arc distance of 16.36 feet,
- (L23) South 89°05'08" West 63.08 feet to the beginning of a tangent curve concave to the south and having a radius of 88 feet,
- (C16) westerly along said last-mentioned curve through a central angle of 10°39'09", an arc distance of 16.36 feet,
- (L24) South 78°25'59" West 50.00 feet to the beginning of a tangent curve concave to the north and having a radius of 72 feet,

- (C17) westerly along said last-mentioned curve through a central angle of 34°16'58", an arc distance of 43.08 feet,
- (L25) South 03°53'53" East 59.70 feet,
- (L26) South 86°06'19" West 724.86 feet,
- (L27) North 03°20'15" West 101.98 feet to the southeasterly terminus of a non-tangent curve concave to the northeast and having a radius of 44 feet, a radial of said last mentioned curve to said last mentioned terminus bears South 03°20'15" East,
- (C18) northwesterly along said last-mentioned curve through a central angle of 88°29'13", an arc distance of 67.95 feet, and
- (L28) South 85°08'58" West 39.84 feet to the southwesterly corner of said Lot 184; thence along said westerly line of Lot 184 and its northerly prolongation,
- (L29) North 00°50'34" West 158.79 feet to the point of beginning.

Containing: 58.30± acres

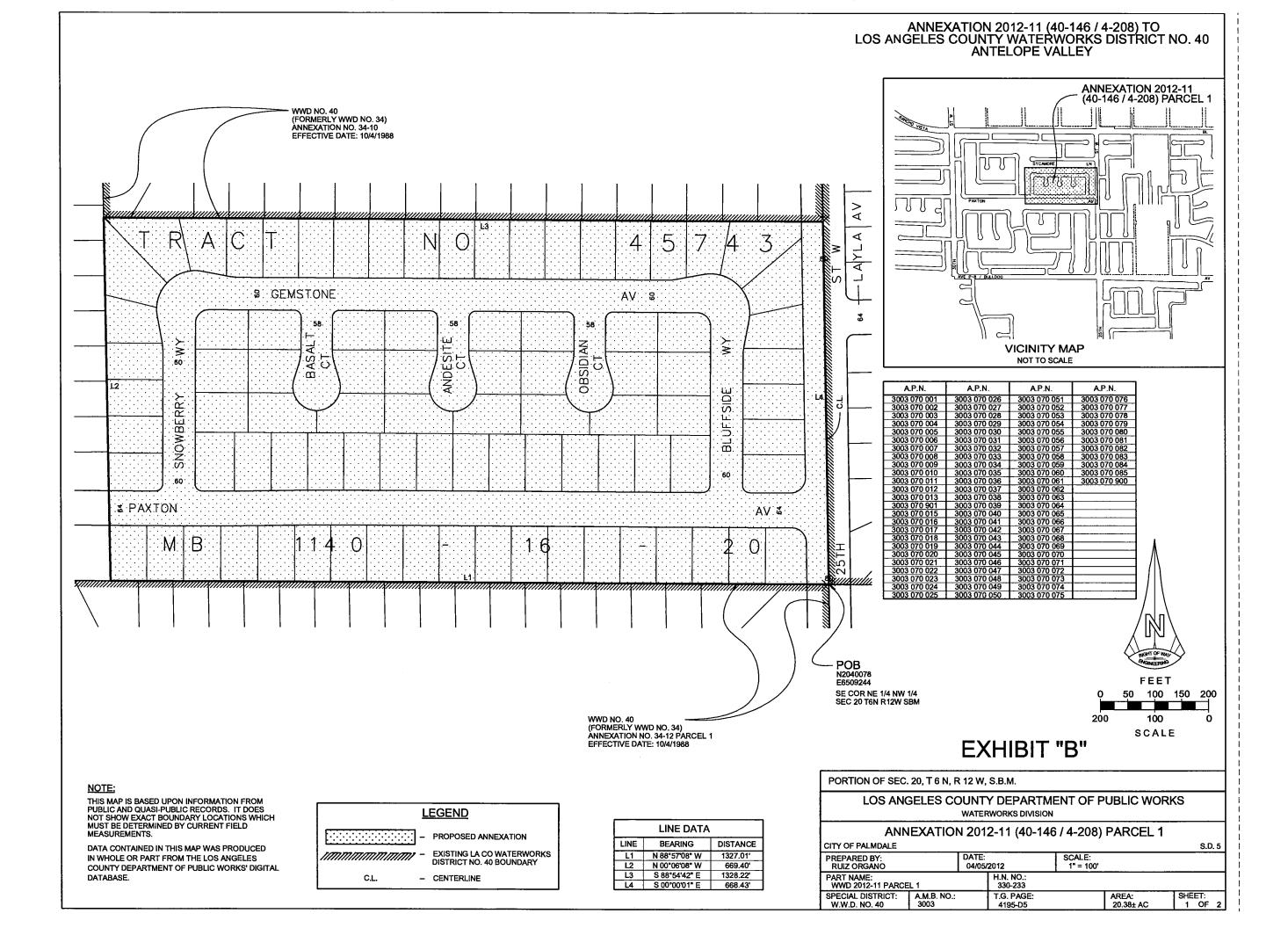
Total annexation area for Parcels 1 and 2: 78.68± acres

For assessment purposes only. This description of land is not a legal property description as defined in the Subdivision Map Act and may not be used as the basis for an offer for sale of the land described.



By LICENSED LAND SURVEYOR Los Angeles County Department of Public Works

Dated APRIL 26 , 7017



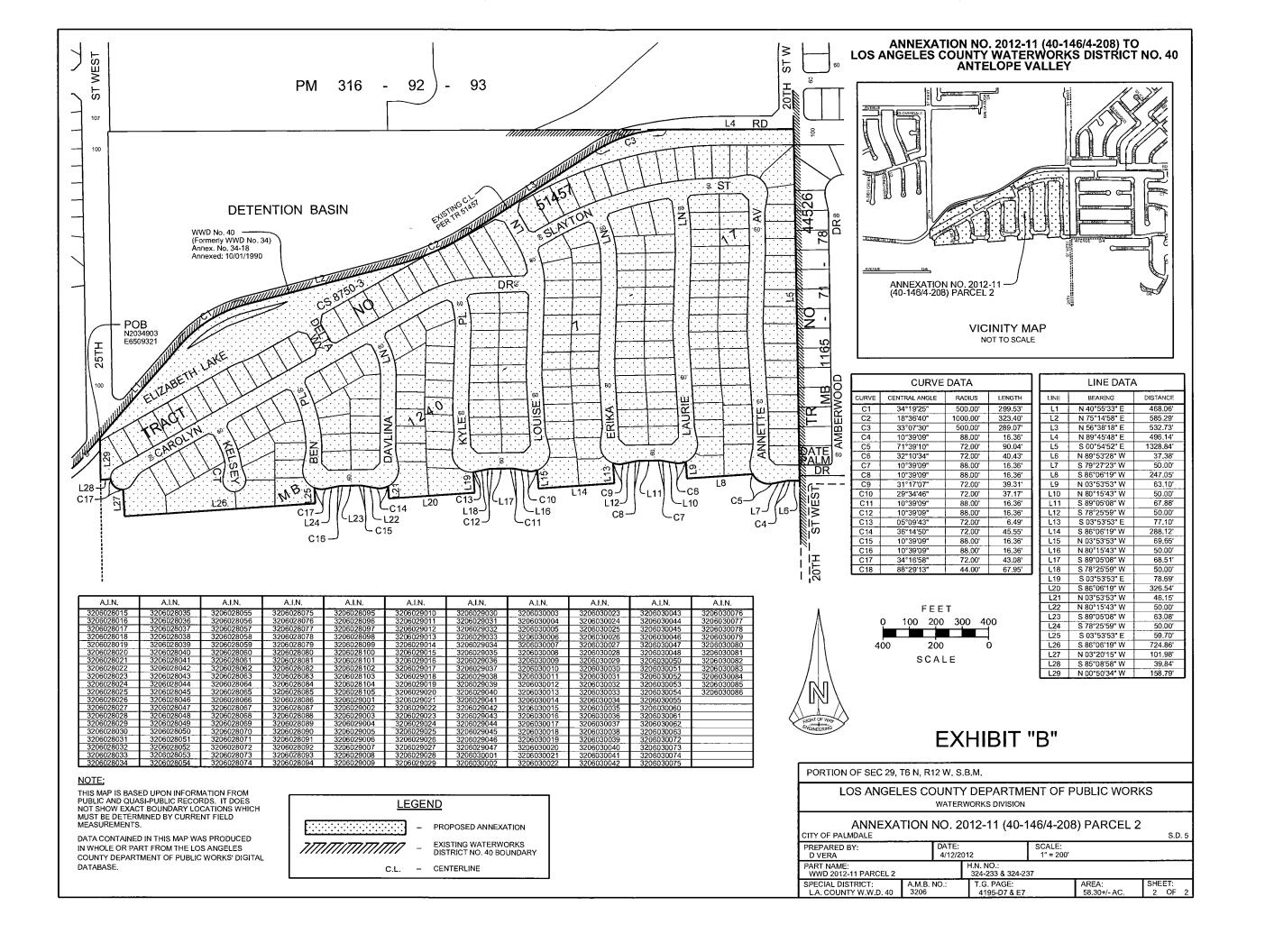


EXHIBIT "A"

LEGAL DESCRIPTION

Annexation 2012-12 (40-147/4-209) to

Los Angeles County Waterworks District No. 40

Antelope Valley

PARCEL 1

All that certain real property, situated in a portion of Section 18, Township 7 North, Range 11 West, S.B.M., in the County of Los Angeles, State of California, lying within the following described boundaries:

Beginning at the northwest corner of said Section 18, said corner having California State Plane Coordinates, NAD 83, of N2078674, E6533159, said corner also being an angle point in the boundary of Los Angeles County Waterworks District No. 40, as same existed on April 5, 2012; thence along the north line of said Section 18,

- (L1) North 89°14'50" East 470.00 feet to the northerly prolongation of that certain course having a bearing and distance of N 00°45'10" W 20.00 feet, in the easterly boundary of Tract No. 46818, as shown on map filed in Book 1139, pages 93 to 96, inclusive, of Maps, in the office of the Registrar-Recorder/County Clerk of said county; thence along said northerly prolongation and said course,
- (L2) South 00°45'10" East 50.00 feet to the northeasterly terminus of that certain curve concave southeasterly and having a radius of 13.00 feet in said easterly boundary, a radial of said curve to said northeasterly terminus bears North 00°45'10" West; thence along said easterly boundary the following curves and course:
- (C1) southwesterly along said curve, through a central angle of 90°00'00", an arc distance of 20.42 feet,
- (L3) South 00°45'10" East 78.00 feet to the beginning of a tangent curve concave northeasterly and having a radius of 13.00 feet, and
- (C2) southeasterly along said last-mentioned curve, through a central angle of 90°00'00", an arc distance of 20.42 feet; thence

(L4) South 00°45'10" East 60.00 feet to the southerly terminus of that certain course

having a bearing and distance of N 00°45'10" W 30.00 feet in said easterly boundary;

thence along said boundary of Los Angeles County Waterworks District No. 40 the

following courses and curves:

(L5) South 89°53'02" West 26.40 feet,

(L6) South 00°45'10" East 107.29 feet,

(L7) North 89°14'50" East 63.00 feet,

(L8) South 14°05'13" East 135.44 feet,

(L9) South 00°25'18" East 624.74 feet,

(L10) South 89°07'27" West 93.42 feet,

(L11) South 89°47'25" West 86.02 feet,

(L12) South 89°07'27" West 177.47 feet to the beginning of a tangent curve concave

southerly and having a radius of 88.00 feet,

(C3) westerly along said last-mentioned curve, through a central angle of 17°23'25", an

arc distance of 26.71 feet.

(L13) South 71°44'02" West 30.00 feet to the beginning of a tangent curve concave

northeasterly and having a radius of 44.00 feet,

(C4) northwesterly along said last-mentioned curve, through a central angle of

87°27'28", an arc distance of 67.16 feet,

(L14) South 89°07'27" West 72.74 feet, and

(L15) North 00°29'21" West 1063.70 feet to the point of beginning.

Containing: 12.71± acres

All that certain real property, situated in a portion of Section 19, Township 7

North, Range 11 West, S.B.M., in the County of Los Angeles, State of California, lying

within the following described boundaries:

Beginning at the intersection of the centerline of Avenue J-8, as said centerline is

shown on map of Tract No. 46723, filed in Book 1146, pages 86 to 89, inclusive, of

Maps, in the office of the Registrar-Recorder/County Clerk of said county, and the

southerly prolongation of the westerly line of said tract, said intersection having

California State Plane Coordinates, NAD 83, of N 2070773, E 6537209, said

intersection also being a point in the boundary of Los Angeles County Waterworks

District No. 40, as same existed on April 10, 2012; thence along said southerly

prolongation and said westerly line,

(L1) North 00°24'06" West 665.75 feet to the northwesterly corner of said tract; thence

along the northerly line of said tract,

(L2) North 88°58'13" East 666.49 feet to the northeasterly corner of said tract; thence

through the southeasterly corner of said tract,

(L3) South 00°24'34" East 666.65 feet to said centerline of Avenue J-8; thence along

said boundary of Los Angeles County Waterworks District No. 40,

(L4) South 89°02'52" West 666.57 feet to the point of beginning.

Containing: 10.19± acres

All that certain real property, situated in a portion of Section 19, Township 7

North, Range 11 West, S.B.M., in the County of Los Angeles, State of California, lying

within the following described boundaries:

Beginning at the intersection of the centerlines of 25th Street East and Avenue

J-10, as said centerlines are shown on map of Tract No. 46460, filed in Book 1145,

pages 48 to 51, inclusive, of Maps, in the office of the Registrar-Recorder/County Clerk

of said county, said intersection having California State Plane Coordinates, NAD 83, of

N 2070091, E 6535879, said intersection also being a point in the boundary of Los

Angeles County Waterworks District No. 40, as same existed on April 4, 2012; thence

(L1) North 89°06'29" East 1333.24 feet to the intersection of the centerlines of Avenue

J-10 and 27th Street East, as said last-mentioned centerlines are shown on map of

Tract No. 47013, filed in Book 1133, pages 69 to 73, inclusive, of said Maps; thence

along said boundary of Los Angeles County Waterworks District No. 40 the following

courses:

(L2) South 00°23'58" East 1998.38 feet,

(L3) South 89°17'24" West 1333.64 feet, and

(L4) North 00°23'13" West 1994.15 feet to the point of beginning.

Containing: 61.05± acres

All that certain real property, situated in a portion of Section 29, Township 7 North, Range 11 West, S.B.M., in the County of Los Angeles, State of California, lying within the following described boundaries:

Commencing at the northwest corner of said Section 29, said corner having California State Plane Coordinates, NAD 83, of N 2068121, E 6538551; thence North 89°56'27" East, along the north line of said Section 29, a distance of 784.95 feet to its intersection with the northerly prolongation of the westerly line of Tract No. 49864, as shown on map filed in Book 1284, pages 19 to 22, inclusive, of Maps, in the office of the Registrar-Recorder/County Clerk of said county, said intersection being the angle point boundary of Los Angeles County Waterworks District No. 40, as same existed on April 4, 2012, said intersection also being the TRUE POINT OF BEGINNING; thence along said boundary the following courses:

- (L1) North 89°56'27" East 315.02 feet,
- (L2) South 02°23'25" East 156.66 feet to the beginning of a tangent curve concave to the northwest and having a radius of 13.00 feet,
- (C1) southwesterly along said curve through a central angle of 92°20'03", an arc distance of 20.95 feet.
- (L3) South 02°23'25" East 58.05 feet,
- (L4) North 89°56'38" East 3.06 feet to the beginning of a tangent curve concave to the southwest and having a radius of 13.00 feet,
- (C2) southeasterly along said last-mentioned curve through a central angle of 87°39'57", an arc distance of 19.89 feet,
- (L5) South 02°23'25" East 11.15 feet to the beginning of a tangent curve concave to the east and having a radius of 412.41 feet,
- (C3) southerly along said last-mentioned curve through a central angle of 25°02'11", an arc distance of 180.21 feet,
- (L6) South 27°25'36" East 2.77 feet to the beginning of a tangent curve concave to the west and having a radius of 13.00 feet,

- (C4) southerly along said last-mentioned curve through a central angle of 92°55'59", an arc distance of 21.09 feet,
- (L7) South 27°25'36" East 58.08 feet,
- (L8) North 65°30'23" East 1.33 feet to the beginning of a tangent curve concave to the south and having a radius of 13.00 feet,
- (C5) easterly along said last-mentioned curve through a central angle of 87°04'01", an arc distance of 19.75 feet.
- (L9) South 27°25'36" East 20.05 feet to the beginning of a tangent curve concave to the northeast and having a radius of 730.00 feet,
- (C6) southeasterly along said last-mentioned curve through a central angle of 13°32'42", an arc distance of 172.58 feet,
- (L10) South 40°58'18" East 15.27 feet to the beginning of a tangent curve concave to the west and having a radius of 13.00 feet,
- (C7) southerly along said last-mentioned curve through a central angle of 92°51'32", an arc distance of 21.07 feet,
- (L11) South 40°58'18" East 60.07 feet,
- (L12) North 51°53'14" East 1.30 feet to the beginning of a tangent curve concave to the south and having a radius of 13.00 feet,
- (C8) easterly along said last-mentioned curve through a central angle of 87°08'28", an arc distance of 19.77 feet,
- (L13) South 40°58'18" East 2.99 feet to the beginning of a tangent curve concave to the southwest and having a radius of 496.65 feet,
- (C9) southeasterly along said last-mentioned curve through a central angle of 15°30'03", an arc distance of 134.36 feet,
- (L14) South 68°55'05" West 229.58 feet,
- (L15) North 89°58'30" West 275.54 feet,
- (L16) South 15°57'30" West 202.16 feet,
- (L17) South 00°52'36" East 190.22 feet to the easterly terminus of a non-tangent curve concave to the south and having a radius of 830.00 feet, a radial of said curve to said easterly terminus bears North 11°34'48" East,

- (C10) westerly along said last-mentioned curve through a central angle of 11°04'24", an arc distance of 160.41 feet,
- (L18) North 89°29'36" West 497.20 feet to the beginning of a tangent curve concave to the northeast and having a radius of 13.00 feet,
- (C11) northwesterly along said last-mentioned curve through a central angle of 88°53'19", an arc distance of 20.17 feet,
- (L19) North 00°36'17" West 2.51 feet,
- (L20) North 89°29'36" West 60.01 feet to the northeasterly terminus of a non-tangent curve concave to the northwest and having a radius of 13.00 feet, a radial of said last-mentioned curve to said northeasterly terminus bears North 89°23'43" East,
- (C12) southwesterly along said last-mentioned curve through a central angle of 91°06'41", an arc distance of 20.67 feet,
- (L21) North 89°29'36" West 147.78 feet,
- (L22) North 00°36'17" West 666.46 feet,
- (L23) South 89°29'36" East 785.87 feet, and
- (L24) North 00°40'38" West 634.54 feet to TRUE POINT OF BEGINNING.

Containing: 22.16± acres

Total annexation area for Parcels 1 through 4: 106.11± acres

For assessment purposes only. This description of land is not a legal property description as defined in the Subdivision Map Act and may not be used as the basis for an offer for sale of the land described.



APPROVED AS TO DESCRIPTION

By LICENSED LAND SURVEYOR
Los Angeles County Department of Public Works

Dated ATRIC 76 , 7012

