#### **ANALYSIS**

This ordinance approves a boundary change between the County of Los Angeles and the County of Orange, subject to the stated conditions, whereby 71.24 acres will transfer from the jurisdiction of the County of Orange to the jurisdiction of the County of Los Angeles and 1.28 acres will transfer from the jurisdiction of the County of Los Angeles to the jurisdiction of the County of Orange.

ANDREA SHERIDAN ORDIN

County Counsel

THOMAS J/FAUGHNAN
Principal Deputy County Counsel

**Property Division** 

TJF:ss

Requested: (07/06/2011)

Revised: (07/19/2011)

ORDINANCE NO.	

An ordinance of the County of Los Angeles approving and adopting a boundary change between the County of Orange and the County of Los Angeles.

The Board of Supervisors of the County of Los Angeles ordains as follows:

SECTION 1. The purpose of this ordinance is to approve and implement a minor boundary change pursuant to California Government Code section 23200, et seq., between the County of Los Angeles and the County of Orange as initiated by resolution of the County of Orange Board of Supervisors adopted on March 1, 2011, pursuant to section 23203 of the Government Code. The County of Orange proposed a boundary line change involving seven (7) areas along the San Gabriel River and Coyote Creek.

pursuant to section 25206 of the Government Code, the County of Los Angeles, as the conducting county for the proceedings, adopted its resolution on April 5, 2011, setting a hearing on the proposed boundary change for May 10, 2011, which was then continued to June 28, 2011. On that date, there being no majority written protest by the property owners and no written protest by the Board of Supervisors of either affected county, County Counsel was instructed by the Board of Supervisors to prepare an ordinance for a proposed boundary change, subject to the withdrawal of Areas 2, 3, and 6 from the boundary change proposal and certain other conditions, that would have the effect of transferring four (4) of the areas identified in the County of Orange resolution between the counties. The proposed change of boundary line as described in Exhibits A1, A4, HOA.807440.1

A5, and A7, which are attached hereto and incorporated herein by reference (the "Boundary Change"), would have the effect of transferring the four (4) areas between the counties as follows: Areas 1, 4, and 5 from the jurisdiction of the County of Orange to the jurisdiction of the County of Los Angeles, and Area 7 from the jurisdiction of the County of Los Angeles to the jurisdiction of the County of Orange. Pursuant to section 23210 of the Government Code, the Board of Supervisors of each affected county must adopt substantially similar ordinances approving the Boundary Change.

**SECTION 3.** The Boundary Change meets the conditions of section 23202 of the Government Code in that the new boundary line resulting from the Boundary Change is not more than five (5) miles from its original location, and the Boundary Change does not reduce the area or population of the County of Los Angeles or the County of Orange by more than five (5) percent.

SECTION 4. The Boundary Change is subject to the condition that neither county shall assert any claims of liability against the other for any defects or conditions that may exist at the time the Boundary Change becomes final with respect to each affected territory regarding matters affecting: (1) boundaries, surveys, maps, and monuments; (2) property tax assessments, liens, and collections; (3) indexing and recordation of documents; (4) land use and zoning; (5) building standards and inspections; (6) police, fire, health and safety regulations, and enforcement; and (7) geological and environmental conditions, except that the foregoing shall not apply to

2

HOA.807440.1

any claims or liability for any defects arising from the intentional or negligent tortious conduct of the officers, agents, and employees of either county occurring prior to the time the Boundary Change becomes final.

**SECTION 5.** The Boundary Change is subject to the condition that each county shall cooperate with the other in regards to the duties imposed by California Government Code sections 23211 through 23220, inclusive.

**SECTION 6.** The Boundary Change is subject to the condition that each county shall waive any fees, charges, or other consideration related to the processing of the Boundary Change.

**SECTION 7.** The Boundary Change is subject to the condition that appropriate County of Los Angeles departments shall: (1) collect or otherwise eliminate any delinquent taxes, assessments, liens, and other charges prior to the effective date of the Boundary Change; or (2) pursue appropriate administrative or legal action to the extent economically feasible that provides for the ability of the County of Los Angeles to collect such debts at some point in the future.

SECTION 8. The Boundary Change is subject to the condition that prior to the effective date of the Boundary Change, the Los Angeles County Flood Control District and the cities of Long Beach and Seal Beach shall amend their respective agreements with respect to the maintenance of the San Gabriel River Bike Trail to reflect that the City of Long Beach will assume maintenance responsibility for the San Gabriel River Bike Trail located within Area 5.

HOA.807440.1 3

SECTION 9. The Boundary Change is subject to the condition that after the effective date the County of Orange shall collect and forward to the County of Los Angeles all existing and future debt obligation payments for the parcels transferred to the County of Orange for payment against the debt service of the respective agencies.

SECTION 10. The Boundary Change shall only become effective upon the completion of all of the above conditions that must occur prior to the effective date, and the completion of all of the following changes of organization: (1) City of Long Beach Reorganization No. 2011-13 (County Boundary Adjustment); (2) County Boundary Reorganization for the City of Los Alamitos (RO 11-02); and (3) County Boundary Reorganization for the City of Seal Beach (RO 11-03), after completion of proceedings before the respective local agency formation commissions for the counties conducted in compliance with the Cortese-Knox-Hertzberg Local Government Reorganization Act of 2000. The effective date of the Boundary Change and all said changes of organization shall be the same. In the event that any of these prerequisite conditions are not met, the boundary line between the two counties shall not change.

4

HOA.807440.1

# EXHIBIT A1

## COUNTY BOUNDARY ADJUSTMENT AREA 1 FROM ORANGE COUNTY TO LOS ANGELES COUNTY

County Boundary Reorganization for the City of Seal Beach (RO 11-03)

Detach From:

City of Seal Beach, Orange County Vector Control District, Orange County Cemetery District, Orange County Parks (CSA 26), Orange County Sanitation District, Orange County Water District and the Municipal Water District of Orange County

City of Long Beach Reorganization No. 2011-13 (County Boundary Adjustment)
Annex To:

City of Long Beach, Los Angeles County Sanitation District No. 3 and the Water Replenishment District of Southern California

A portion of the southeast quarter of Section 10 and a portion of Section 15, both Sections in Township 5 South, Range 12 West, S.B.M., in the City of Seal Beach, County of Orange, State of California, described as follows:

4

5

1

2

3

6

8

10

9

12

11

13 14

15

16

Beginning at an angle point in the existing common boundary line between Orange and Los Angeles Counties described as Los Angeles/Orange County Corner No. 1 in California Government Code Section 23130, said point being an angle point in the northwesterly boundary line of the City of Seal Beach as established by the "Incorporation" of the City of Seal Beach, certified October 25, 1915, said point also shown on that certain Record of Survey, recorded November 3, 1969 in Book 90, Pages 23 through 30 of Record of Surveys in the office of the County recorder of said Orange County;

Thence along the existing common boundary line between Orange and Los Angeles Counties North 57°10'40" East 554.61 feet, more or less, to a point on the southwesterly right-of-way line of Marina Drive, 80 feet wide, as shown on said Record of Survey;

### COUNTY BOUNDARY ADJUSTMENT AREA 1 FROM ORANGE COUNTY TO LOS ANGELES COUNTY

County Boundary Reorganization for the City of Seal Beach (RO 11-03)

Detach From:

City of Seal Beach, Orange County Vector Control District, Orange County Cemetery
District, Orange County Parks (CSA 26), Orange County Sanitation District, Orange
County Water District and the Municipal Water District of Orange County

City of Long Beach Reorganization No. 2011-13 (County Boundary Adjustment)
Annex To:

City of Long Beach, Los Angeles County Sanitation District No. 3 and the Water Replenishment District of Southern California

Thence leaving said existing common boundary line between Orange and Los Angeles

Counties and the southwesterly right-of-way line of Marina Drive, South 39°06'56" West 409.43

feet, to the northeasterly corner of the land described in that certain document entitled

"Tidelands Lease" recorded March 11, 1968 in Book 8539, Page 608, Official Records of said

Orange County,

Thence along the southeasterly and southwesterly lines of said document entitled "Tidelands Lease", through the following courses:

- South 17°28'11" West 700.00 feet;
- 9 | South 28°48'57" West 3450.00 feet;
- North 61°11'03" West 624.34 feet, more or less, to its intersection with the existing common boundary line between Orange and Los Angeles Counties;
  - Thence leaving said southwesterly line and along said common boundary line, North 33°00'00" East 4061.94 feet, more or less, to the **Point of Beginning**.
  - The above-described parcel of land contains 44.46 Acres, more or less.

16

12

13

14

1

2

3

4

5

### **COUNTY BOUNDARY ADJUSTMENT AREA 1** FROM ORANGE COUNTY TO LOS ANGELES COUNTY

County Boundary Reorganization for the City of Seal Beach (RO 11-03)

**Detach From:** 

City of Seal Beach, Orange County Vector Control District, Orange County Cemetery District, Orange County Parks (CSA 26), Orange County Sanitation District, Orange County Water District and the Municipal Water District of Orange County

City of Long Beach Reorganization No. 2011-13 (County Boundary Adjustment) Annex To:

City of Long Beach, Los Angeles County Sanitation District No. 3 and the Water Replenishment District of Southern California

All as shown on Exhibit "B" attached hereto and by this reference made a part thereof.

This document was prepared by me or

under my supervision.

Dated this 12 day of September, 2011

Anna M. Beal L.S. 4955 My license expires: 12/31/2011

This proposal does meet with the approval of

the Orange County Surveyor's Office

Raymond L. Mathe, County Surveyor

Dated this day of Softman, 2011

By: Raymond L. Mathe, County Surveyor

L.\$. 6185, My license expires: 3/31/2012





1

2

3

4

5

6

7

8

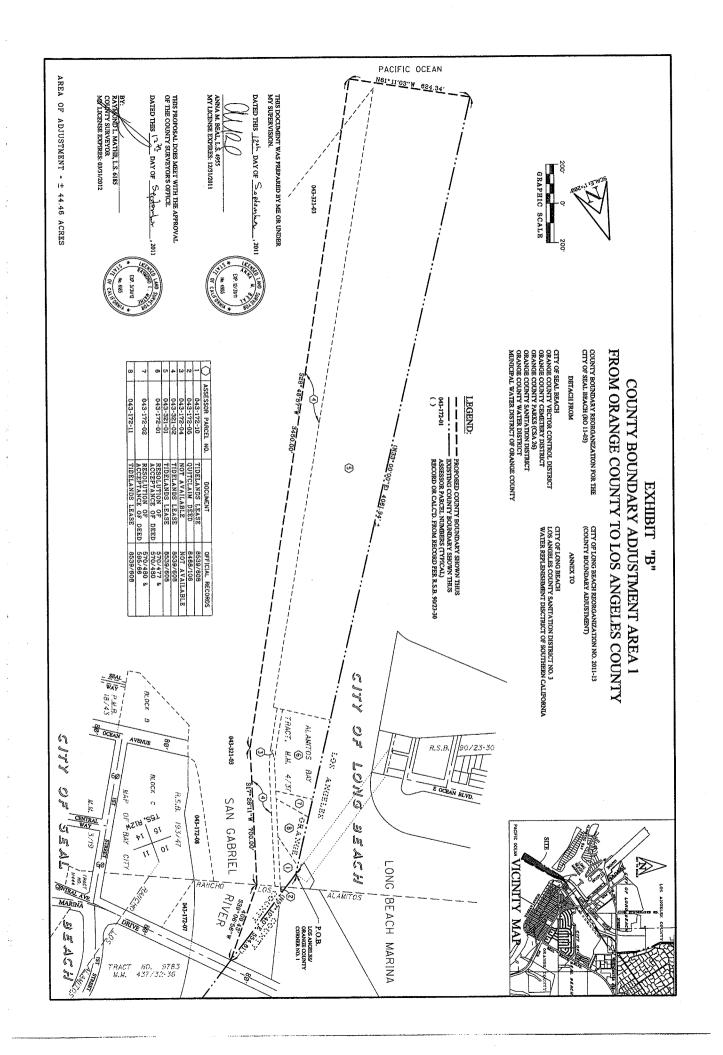
9

10

11

12

13



# EXHIBIT A4

### COUNTY BOUNDARY ADJUSTMENT AREA 4 FROM ORANGE COUNTY TO LOS ANGELES COUNTY

County Boundary Reorganization for the City of Seal Beach (RO 11-03)

Detach From:

City of Seal Beach, Orange County Vector Control District, Orange County Cemetery
District, Orange County Parks (CSA 26), Orange County Sanitation District, Orange
County Water District and the Municipal Water District of Orange County

City of Long Beach Reorganization No. 2011-13 (County Boundary Adjustment)

Annex To:

City of Long Beach, Greater Los Angeles County Vector Control District, Los Angeles
County Sanitation District No. 3 and the Water Replenishment District of Southern
California

A portion of Section 11, Township 5 South, Range 12 West, S.B.M., in the City of Seal Beach, County of Orange, State of California, described as follows:

2

4

5

6

7

8

9

1

Los Angeles Counties described as Los Angeles/Orange County Corner No. 1 in California Government Code Section 23130, said point being an angle point in the northwesterly boundary line of the City of Seal Beach as established by the "Incorporation" of the City of Seal Beach, certified October 25, 1915, said point also shown on that certain Record of Survey, recorded November 3, 1969 in Book 90, Pages 23 through 30 of Record of Surveys, in the office of the

Commencing at an angle point in the existing common boundary line between Orange and

10

11

12

13

County Recorder of said Orange County;

Thence along the existing common boundary line between Orange and Los Angeles

Counties North 57°10'40" East 3238.74 feet, more or less, to a point on the easterly right-of-way

line of Pacific Coast Highway, 100 feet wide, as shown on said Record of Survey, said point

also being the **True Point of Beginning**;

### COUNTY BOUNDARY ADJUSTMENT AREA 4 FROM ORANGE COUNTY TO LOS ANGELES COUNTY

County Boundary Reorganization for the City of Seal Beach (RO 11-03)

Detach From:

City of Seal Beach, Orange County Vector Control District, Orange County Cemetery District, Orange County Parks (CSA 26), Orange County Sanitation District, Orange County Water District and the Municipal Water District of Orange County

City of Long Beach Reorganization No. 2011-13 (County Boundary Adjustment)

Annex To:

City of Long Beach, Greater Los Angeles County Vector Control District, Los Angeles
County Sanitation District No. 3 and the Water Replenishment District of Southern
California

Thence continuing along the existing common boundary line between Orange and Los Angeles Counties, North 57°10'40" East 2788.42 feet, more or less, to its intersection with the southeasterly line of that certain parcel of land described as Parcel 1 in a deed recorded February 15, 1961 in Book 5629, Page 527, Official Records of said Orange County, said intersection being a point on a curve concave northwesterly and having a radius of 700.00 feet, and to which point a radial line bears South 63°49'30" East;

Thence leaving said existing common boundary line between Orange and Los Angeles Counties, along the southeasterly line of the land described in said deed and along the southeasterly lines of the land described in a Deed recorded December 9, 1964 in Book 7336, Page 801 and in a Judgment Quieting Title, Case No. 174,688 of the Superior Court, recorded May 26, 1970 in Book 9299, Page 272, both of Official Records of said Orange County, through the following courses:

Southwesterly along said curve an arc distance of 378.77 feet, through a central angle of 31°00′10":

14 15

1

2

3

4

5

6

7

8

9

10

11

12

### **COUNTY BOUNDARY ADJUSTMENT AREA 4** FROM ORANGE COUNTY TO LOS ANGELES COUNTY

County Boundary Reorganization for the City of Seal Beach (RO 11-03) **Detach From:** 

City of Seal Beach, Orange County Vector Control District, Orange County Cemetery District, Orange County Parks (CSA 26), Orange County Sanitation District, Orange **County Water District and the Municipal Water District of Orange County** 

City of Long Beach Reorganization No. 2011-13 (County Boundary Adjustment) Annex To:

City of Long Beach, Greater Los Angeles County Vector Control District, Los Angeles County Sanitation District No. 3 and the Water Replenishment District of Southern California

- South 57°10'40" West 227.96 feet, to the beginning of a curve concave northwesterly and 1 having a radius of 700.00 feet; 2
- Southwesterly along said curve an arc distance of 154.37 feet, through a central angle of 3 12°38'08": 4
- South 69°48'48" West 50.00 feet to the beginning of a curve concave southeasterly and having 5
- Southwesterly along said curve an arc distance of 110.27 feet, through a central angle of 7 12°38'08";
- South 57°10'40" West 150.00 feet to the beginning of a curve concave southeasterly and having 9 a radius of 500.00 feet; 10
- Southwesterly along said curve an arc distance of 110.27 feet, through a central angle of 11 12°38'08"; 12
- South 44°32'32" West 50.00 feet to the beginning of a curve concave northwesterly and having 13 a radius of 700.00 feet; 14

6

8

a radius of 500.00 feet;

### COUNTY BOUNDARY ADJUSTMENT AREA 4 FROM ORANGE COUNTY TO LOS ANGELES COUNTY

County Boundary Reorganization for the City of Seal Beach (RO 11-03)

Detach From:

City of Seal Beach, Orange County Vector Control District, Orange County Cemetery District, Orange County Parks (CSA 26), Orange County Sanitation District, Orange County Water District and the Municipal Water District of Orange County

City of Long Beach Reorganization No. 2011-13 (County Boundary Adjustment)

Annex To:

City of Long Beach, Greater Los Angeles County Vector Control District, Los Angeles
County Sanitation District No. 3 and the Water Replenishment District of Southern
California

Southwesterly along said curve an arc distance of 154.37 feet, through a central angle of 12°38'08";

South 57°10'40" West 1483.96 feet to the southwest corner of the land described in the aforesaid Judgment Quieting Title, Case No. 174,688 of the Superior Court and the easterly right-of-way line of Pacific Coast Highway, 100 feet wide, said point being on a curve concave westerly, having a radius of 2050.00 feet, and to which point a radial line bears North 88°18'31" East; Thence northerly along said curve an arc distance of 114.94 feet, through a central angle

of 03°12'45" to the **True Point of Beginning**.

The above-described parcel of land contains 5.79 acres, more or less.

All as shown on Exhibit "B" attached hereto and by this reference, made a part thereof

13

1

2

3

5

6

7

8

9

10

11

12

14

### COUNTY BOUNDARY ADJUSTMENT AREA 4 FROM ORANGE COUNTY TO LOS ANGELES COUNTY

County Boundary Reorganization for the City of Seal Beach (RO 11-03)

Detach From:

City of Seal Beach, Orange County Vector Control District, Orange County Cemetery District, Orange County Parks (CSA 26), Orange County Sanitation District, Orange County Water District and the Municipal Water District of Orange County

City of Long Beach Reorganization No. 2011-13 (County Boundary Adjustment)

Annex To:

City of Long Beach, Greater Los Angeles County Vector Control District, Los Angeles
County Sanitation District No. 3 and the Water Replenishment District of Southern
California

1	This document was prepared by me or
2	under my supervision.
3	Dated this 24 day of August, 2011
4	
5	Anna M. Beal L.S. 4955

My license expires 12/31/2011



This document does meet the approval of

the Orange County Surveyor's Office

Raymond L. Mathe, County Surveyor

Dated this 24 day of A was , 201

Raymond L. Mathe, County Surveyor
L.S. 6185, My license expires 3/31/2012



15

6

7

8

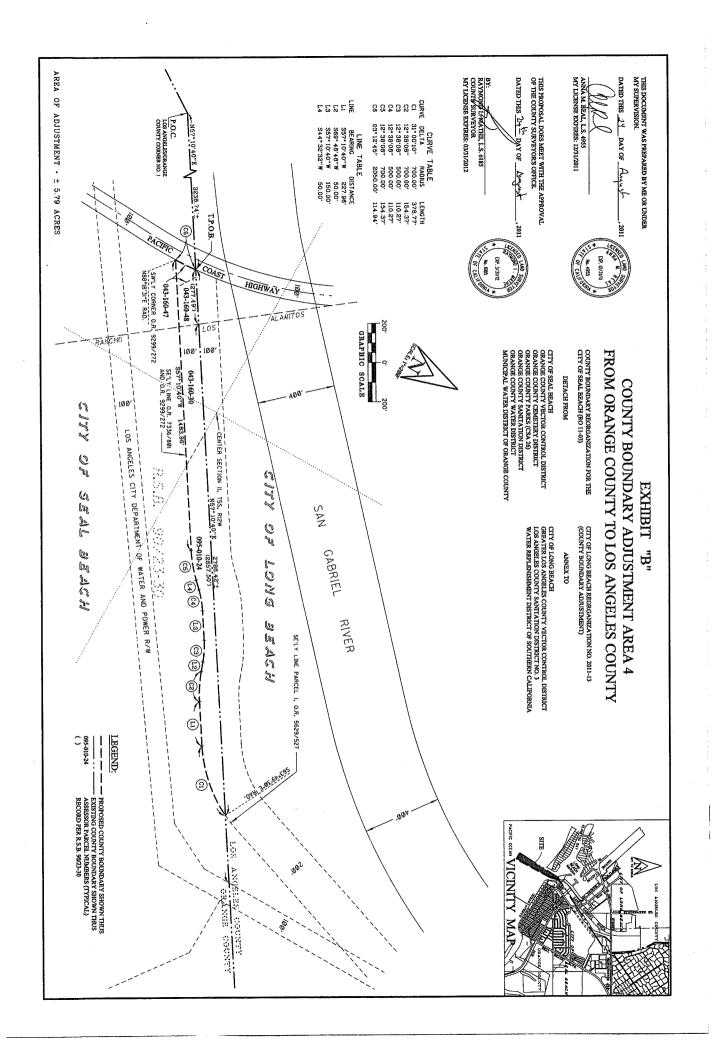
9

10

11

12

13



# EXHIBIT A5

### COUNTY BOUNDARY ADJUSTMENT AREA 5 FROM ORANGE COUNTY TO LOS ANGELES COUNTY

County Boundary Reorganization for the City of Seal Beach (RO 11-03)

**Detach From:** 

City of Seal Beach, Unincorporated Territory of County of Orange, Orange County Vector Control District, Orange County Cemetery District, Orange County Parks (CSA 26), Orange County Sanitation District, Orange County Water District and the Municipal Water District of Orange County

City of Long Beach Reorganization No. 2011-13 (County Boundary Adjustment)

Annex To:

City of Long Beach, Greater Los Angeles County Vector Control District, Los Angeles Sanitation District No. 19 and the Water Replenishment District of Southern California

A portion of the West Half of Section 36, Township 4 South, Range 12 West and a portion of the Northeast quarter of Section 2, Township 5 South, Range 12 West, S.B.M., in the City of Seal Beach, County of Orange, State of California, described as follows:

Beginning at an angle point in the existing common boundary line between Orange and Los Angeles Counties, described as Los Angeles/Orange County Corner No. 6 in "California Government Code Section 23130", said point being an angle point in the easterly boundary line of Lot 314 of Tract Map No. 21550, recorded in Book 636, Pages 43 through 49, inclusive, of Maps, in the office of the County Recorder of Los Angeles County, said point also being South 27°55′55" West 517.77 feet, more or less, from an angle point in the westerly boundary line of the City of Seal Beach as established by "Annexation No. 64-1" to said City of Seal Beach;

Thence along said existing common boundary line as established by "Government Code Section 23130" and the westerly line of the City of Seal Beach, North 27°55'55" East 3148.13 feet, more or less, to its intersection with the easterly right-of-way line of the San Gabriel River, 400 feet wide, as described in a deed recorded May 29, 1925 in Book 3984, Page 236, Official Records of Los Angeles County;

2

1

4

5 6

7

8

10 11

12 13

## COUNTY BOUNDARY ADJUSTMENT AREA 5 FROM ORANGE COUNTY TO LOS ANGELES COUNTY

County Boundary Reorganization for the City of Seal Beach (RO 11-03)

**Detach From:** 

**District of Orange County** 

City of Seal Beach, Unincorporated Territory of County of Orange, Orange County Vector Control District, Orange County Cemetery District, Orange County Parks (CSA 26), Orange County Sanitation District, Orange County Water District and the Municipal Water

City of Long Beach Reorganization No. 2011-13 (County Boundary Adjustment)

Annex To:

City of Long Beach, Greater Los Angeles County Vector Control District, Los Angeles
Sanitation District No. 19 and the Water Replenishment District of Southern California

1

2

4

6

7

8

10

11

12 13

14

15

Thence leaving said existing common boundary line between Orange and Los Angeles Counties and along said easterly right-of-way line, through the following courses:

South 22°14'34" West 1702.90 feet to the beginning of a curve concave easterly and having a radius of 2664.93 feet;

Southerly along said curve an arc distance of 1020.47 feet, through a central angle of 21°56'24"; South 00°18'10" West 1235.67 feet to a point on the existing common boundary line between Orange and Los Angeles Counties as established by said "Government Code Section 23130", said point also being on the westerly boundary line of the City of Seal Beach as established by "Annexation No. 7" to said City of Seal Beach;

Thence leaving said easterly line, northwesterly, along said existing common boundary line between Orange and Los Angeles Counties to the **Point of Beginning**.

Page 2 of 3

The above-described parcel of land contains 21.02 acres, more or less.

All as shown on Exhibit "B" attached hereto and by this reference, made a part thereof.

### COUNTY BOUNDARY ADJUSTMENT AREA 5 FROM ORANGE COUNTY TO LOS ANGELES COUNTY

County Boundary Reorganization for the City of Seal Beach (RO 11-03)

**Detach From:** 

City of Seal Beach, Unincorporated Territory of County of Orange, Orange County Vector Control District, Orange County Cemetery District, Orange County Parks (CSA 26),

Orange County Sanitation District, Orange County Water District and the Municipal Water District of Orange County

City of Long Beach Reorganization No. 2011-13 (County Boundary Adjustment)

Annex To:

City of Long Beach, Greater Los Angeles County Vector Control District, Los Angeles Sanitation District No. 19 and the Water Replenishment District of Southern California

This document was prepared by me or

under my supervision.

Dated thist 2 th day of September 2011

Anna M. Beal L.S. 4955

My license expires 12/31/2011

This proposal does meet the approval of

the Orange County Surveyor's Office

Raymond L. Mathe, County Surveyor Dated this <u>p. \*\*</u> day of <u>Sq. \*\*</u>, 201

 EXP. 3/3VI2

No. 6885

EXP. 12/31/1

1

2

4

3

5 6

7

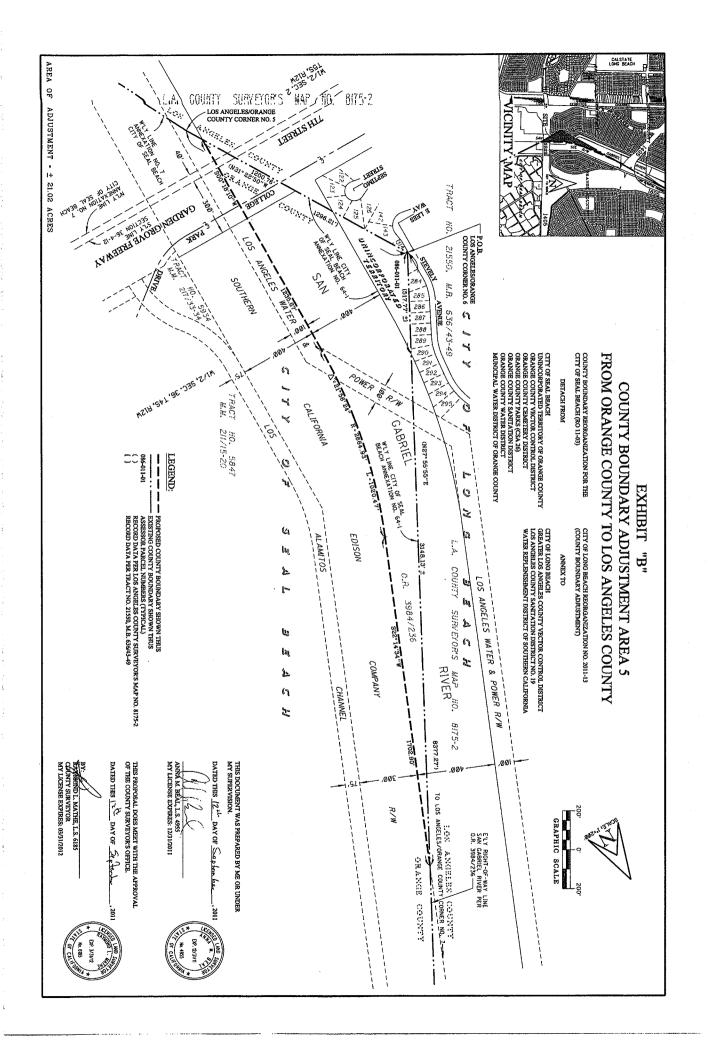
8

9

10

11 12

13



## EXHIBIT A7

### COUNTY BOUNDARY ADJUSTMENT AREA 7 FROM LOS ANGELES COUNTY TO ORANGE COUNTY

City of Long Beach Reorganization No. 2011-13 (County Boundary Adjustment)

Detach From:

City of Long Beach, Greater Los Angeles County Vector Control District, Los Angeles
County Sanitation District No. 19 and Water Replenishment District of Southern
California

County Boundary Reorganization for the City of Los Alamitos (RO 11-02)

Annex To:

City of Los Alamitos, Orange County Vector Control District, Orange County Cemetery
District, Orange County Parks (CSA 26), Orange County Sanitation District, Orange
County Water District, Municipal Water District of Orange County and Rossmoor/Los
Alamitos Area Sewer District

A portion of the Northeast Quarter of Section 19, Township 4 South, Range 11 West, S.B.M., in the City of Long Beach, County of Los Angeles, State of California, described as follows:

2

4

5

6

1

Commencing at an angle point in the existing common boundary line between Orange and Los Angeles Counties and designated as Los Angeles/Orange County Corner No. 10 as described in "California Government Code Section 23130";

Thence along the existing common boundary line between Orange and Los Angeles

the City of Long Beach as established by Increment No. 177 to said City of Long Beach,

7

8

9

10

11

Counties, South 59°07'40" West 1532.85 feet, more or less, to a point on the southerly right-of-way of East Wardlow Road, 100 feet wide, as shown on that certain Record of Survey, recorded November 13, 2007 in Book 210, Page(s) 83 and 84 of Record of Survey, in the Office of the

County Recorder of Los Angeles County, said point being on the southeasterly boundary line of

recorded June 20, 1962, Records of Los Angeles County, said point also being the **True Point** of Beginning;

12 13

### COUNTY BOUNDARY ADJUSTMENT AREA 7 FROM LOS ANGELES COUNTY TO ORANGE COUNTY

City of Long Beach Reorganization No. 2011-13 (County Boundary Adjustment)

Detach From:

City of Long Beach, Greater Los Angeles County Vector Control District, Los Angeles
County Sanitation District No. 19 and Water Replenishment District of Southern
California

County Boundary Reorganization for the City of Los Alamitos (RO 11-02)

Annex To:

City of Los Alamitos, Orange County Vector Control District, Orange County Cemetery District, Orange County Parks (CSA 26), Orange County Sanitation District, Orange County Water District, Municipal Water District of Orange County and Rossmoor/Los Alamitos Area Sewer District

Thence continuing along the existing common boundary line between Orange and Los Angeles Counties, South 59°07'40" West 690.58 feet, more or less, to its intersection with the northwesterly line of the southeasterly 75 feet of Coyote Creek, 450 feet wide as shown on said Record of Survey;

Thence leaving said existing common boundary line between Orange and Los Angeles

Counties, along said northwesterly line and along the northwesterly lines of the following record documents:

- That certain Grant Deed recorded November 14, 1995 as Instrument No. 95-1821402;
- 9 That certain Quitclaim Deed recorded July 14, 1971 as Instrument No. 2712 in Book D5123, 10 Page 629;
- 11 | That certain Grant Deed recorded November 20, 2003 as Instrument No. 03-3515114;
- 12 | That certain Grant Deed recorded September 15, 1994 as Instrument No. 94-1696223;
- 13 | That certain Grant Deed recorded October 17, 1977 as Instrument No. 77-1147998;
  - That certain Grant Deed recorded June 28, 2006 as Instrument No. 06-1424512, all of Official

14

1

2

3

4

5

6

7

### COUNTY BOUNDARY ADJUSTMENT AREA 7 FROM LOS ANGELES COUNTY TO ORANGE COUNTY

City of Long Beach Reorganization No. 2011-13 (County Boundary Adjustment)

Detach From:

City of Long Beach, Greater Los Angeles County Vector Control District, Los Angeles

County Sanitation District No. 19 and Water Replenishment District of Southern

California

County Boundary Reorganization for the City of Los Alamitos (RO 11-02)

Annex To:

City of Los Alamitos, Orange County Vector Control District, Orange County Cemetery
District, Orange County Parks (CSA 26), Orange County Sanitation District, Orange
County Water District, Municipal Water District of Orange County and Rossmoor/Los
Alamitos Area Sewer District

Records of Los Angeles County, North 37°03'06" East 383.08 feet, to an angle point in the northwesterly line of said Grant Deed recorded as Instrument No. 06-1424512, Official Records of said Los Angeles County;

Thence leaving said northwesterly line of the southeasterly 75 feet of Coyote Creek Channel and continuing along said northwesterly line of the last mentioned Grant Deed and along the northerly line of that certain Quitclaim Deed recorded July 28, 1972 as Instrument No. 4828 in Book D5548, Page 879, Official Records of said Los Angeles County through the following courses:

North 49°01'15" East 42.40 feet;

North 75°48'10" East 89.45 feet, to its intersection with the southerly aforementioned right-of-way of East Wardlow Road, 100 feet wide,

Thence leaving said northerly line and along said southerly right-of-way, South 89°44'08" East 243.19 feet to the **True Point of Beginning**.

The above-described parcel of land contains 1.30 acres, more or less.

1

2

3

4

5

7

8

9

10

11

12

13

## COUNTY BOUNDARY ADJUSTMENT AREA 7 FROM LOS ANGELES COUNTY TO ORANGE COUNTY

City of Long Beach Reorganization No. 2011-13 (County Boundary Adjustment)

Detach From:

City of Long Beach, Greater Los Angeles County Vector Control District, Los Angeles
County Sanitation District No. 19 and Water Replenishment District of Southern
California

County Boundary Reorganization for the City of Los Alamitos (RO 11-02)

Annex To:

City of Los Alamitos, Orange County Vector Control District, Orange County Cemetery
District, Orange County Parks (CSA 26), Orange County Sanitation District, Orange
County Water District, Municipal Water District of Orange County and Rossmoor/Los
Alamitos Area Sewer District

All as shown on Exhibit "B" attached hereto and by this reference, made a part thereof.

This document was prepared by me or under my supervision.

Dated this 12 th day of September, 2011

Anna M. Beal L.S. 4955 My license expires 12/31/2011 EXP. 12/31/11

No. 4955

OF CALIFORNIA

10

1

2

3

4

5

6

7

8

11 12

13

14

### **COUNTY BOUNDARY ADJUSTMENT AREA 7** FROM LOS ANGELES COUNTY TO ORANGE COUNTY

City of Long Beach Reorganization No. 2011-13 (County Boundary Adjustment) **Detach From:** 

City of Long Beach, Greater Los Angeles County Vector Control District, Los Angeles County Sanitation District No. 19 and Water Replenishment District of Southern California

County Boundary Reorganization for the City of Los Alamitos (RO 11-02) Annex To:

City of Los Alamitos, Orange County Vector Control District, Orange County Cemetery District, Orange County Parks (CSA 26), Orange County Sanitation District, Orange County Water District, Municipal Water District of Orange County and Rossmoor/Los **Alamitos Area Sewer District** 

This proposal does meet the approval of

the Orange County Surveyor's Office

Raymond L. Mathe, County Surveyor

Dated this 12 day of 54

By: Raymond L. Mathe, County Surveyor

L.S. \$185, My license expires 3/31/2012

9 10

1

2

3

4

5

6

7

8

11 12

13 14

