

COUNTY OF LOS ANGELES DEPARTMENT OF PUBLIC WORKS

"To Enrich Lives Through Effective and Caring Service"

900 SOUTH FREMONT AVENUE ALHAMBRA, CALIFORNIA 91803-1331 Telephone: (626) 458-5100 http://dpw.lacounty.gov

ADDRESS ALL CORRESPONDENCE TO: P.O. BOX 1460 ALHAMBRA, CALIFORNIA 91802-1460

November 10, 2009

GAIL FARBER, Director

The Honorable Board of Supervisors County of Los Angeles 383 Kenneth Hahn Hall of Administration 500 West Temple Street Los Angeles, California 90012 ADOPTED

BOARD OF SUPERVISORS COUNTY OF LOS ANGELES

28 November 10, 2009

U. Hamae SACHI A. HAMAI **EXECUTIVE OFFICER**

Dear Supervisors:

GRANT OF EASEMENTS FROM THE LOS ANGELES COUNTY FLOOD CONTROL DISTRICT TO THE CITY OF LOS ANGELES LOS ANGELES RIVER AT VANOWEN STREET - PARCELS 370, 489, AND 1900 LOS ANGELES RIVER AT WINNETKA AVENUE - PARCELS 368, 369, AND 1812 IN THE CITY OF LOS ANGELES SUPERVISORIAL DISTRICT 3 3 VOTES

SUBJECT

This action is to approve the grant of easements from the Los Angeles County Flood Control District to the City of Los Angeles for temporary construction and public road right-of-way purposes in, on, over, and across the Los Angeles River.

IT IS RECOMMENDED THAT YOUR BOARD ACTING AS THE GOVERNING BODY OF THE LOS ANGELES COUNTY FLOOD CONTROL DISTRICT:

1. Acting as the responsible agency, find that these projects are categorically exempt from the provisions of the California Environmental Quality Act.

2. Find that the grant of easements for temporary construction and public road right-of-way purposes will not interfere with the use of the Los Angeles River for any purpose of the Los Angeles County Flood Control District.

3. Approve the grant of easements from the Los Angeles County Flood Control District to the City of Los Angeles, for temporary construction and public road right-of-way purposes in Los Angeles River Parcels 370, 489, and 1900, (Vanowen Street) and in Los Angeles River Parcels 368, 369, and 1812 (Winnetka Avenue), for \$37,300 and \$135,500, respectively.

4. Instruct the Chairman to sign the Easement documents and authorize delivery to the City of Los Angeles.

PURPOSE/JUSTIFICATION OF RECOMMENDED ACTION

The purpose of the recommended action is to obtain your Board's approval to grant easements for temporary construction and public road right-of-way purposes in, on, over, and across Los Angeles River Parcels 370, et al., and Parcels 368, et al., from the Los Angeles County Flood Control District (LACFCD) to the City of Los Angeles. The City requested the easements in connection with their Vanowen Street and Winnetka Avenue Bridge widening projects.

Implementation of Strategic Plan Goals

The Countywide Strategic Plan directs the provisions of Operational Effectiveness (Goal 1) and Community and Municipal Services (Goal 3). This transaction allows for the safety upgrade and maintenance of community infrastructure, and the revenue from this transaction will help promote fiscal responsibility for the operation and maintenance of flood control facilities.

FISCAL IMPACT/FINANCING

There will be no impact to the County General Fund.

The proposed selling price of \$37,300 for the Vanowen Street easements and \$135,500 for the Winnetka Avenue easements represents the fair market value of the easements. These amounts have been paid and deposited into the Flood Control District Fund.

FACTS AND PROVISIONS/LEGAL REQUIREMENTS

The parcels are located north of Victory Boulevard, between Mason Avenue and Corbin Avenue, in the City of Los Angeles.

The City's bridge seismic retrofit and widening projects will upgrade the structure and geometry to meet Vanowen Street and Winnetka Avenue's status as a major arterial that would add capacity for the Winnetka Avenue bridge and increase safety for vehicular traffic on both bridges.

The grant of easements is authorized by Section 2, Paragraph 13, of the Los Angeles County Flood Control Act. This Section provides as follows: "Said Los Angeles County Flood Control District is hereby declared to be a body corporate and politic, and as such shall have the power...13. To lease, sell, or dispose of any property (or any interest therein) whenever in the judgment of said board of supervisors, said property, or any interest therein or part thereof, is no longer required for the purpose of said district..."

The easements are not considered adverse to the LACFCD's purposes and will not hinder the use of the flood control channel for possible transportation, utility, or recreational corridors. Moreover, the Easement documents will reserve paramount rights for LACFCD purposes.

The enclosed Easement documents have been approved by County Counsel as to form and will be recorded.

ENVIRONMENTAL DOCUMENTATION

This proposed grant of easements is categorically exempt from the provisions of the California Environmental Quality Act (CEQA) pursuant to Section 15302(c) of the CEQA guidelines and Class 2 (e) of the Environmental Reporting Procedures and Guidelines adopted by your Board on November 17, 1987. These exemptions provide for reconstruction of existing structures with new structures of substantially the same size, purpose, and capacity. The widening of these bridges to match the approaching roadway is not considered an increase to the overall system. The City of Los Angeles is the lead agency for this project, and a Notice of Exemption was prepared by the City and filed with the County Clerk on September 11, 2008.

IMPACT ON CURRENT SERVICES (OR PROJECTS)

This action allows for the joint use of the LACFCD's right of way without interfering with the primary mission of the LACFCD.

CONCLUSION

Please return one adopted copy of this letter and the five original executed Easement documents to the Department of Public Works, Survey/Mapping & Property Management Division. Retain the duplicates for your files.

The Honorable Board of Supervisors 11/10/2009 Page 4

Respectfully submitted,

Haie Farher

GAIL FARBER Director

GF:SGS:hp

Enclosures

c: Auditor Controller (Accounting Division - Asset Management) Chief Executive Office (Lari Sheehan) County Counsel Executive Office

ORIGINAL

RECORDING REQUESTED BY AND MAIL TO:

City of Los Angeles Bureau of Engineering Bridge Improvement Program 221 North Figueroa Street, No. 350 Los Angeles, CA 90012-4399 Attention Wenn Chyn

THIS DOCUMENT IS EXEMPT FROM DOCUMENTARY TRANSFER TAX PURSUANT TO SECTION 11922 OF THE REVENUE & TAXATION CODE.

THIS DOCUMENT IS EXEMPT FROM RECORDING FEES PURSUANT TO SECTION 27383 OF THE GOVERNMENT CODE.

Space Above This Line Reserved for Recorder's Use

Assessor's Identification Number: 2136-017-903 (Portion)

TEMPORARY CONSTRUCTION EASEMENT

For a valuable consideration, receipt of which is hereby acknowledged, the LOS ANGELES COUNTY FLOOD CONTROL DISTRICT, a body corporate and politic, does hereby grant to the CITY OF LOS ANGELES, a municipal corporation (hereinafter referred to as CITY), a temporary construction easement in, on, over, and across the real property in the City of Los Angeles, County of Los Angeles, State of California, described in Exhibit A, and shown on and delineated on Exhibit B, both attached hereto and by this reference made a part hereof.

Together with the further right to enter upon and to pass and repass over and along said easement and right of way to deposit tools, implements, and other materials thereon by said CITY, its officers, agents, and employees, and by persons under contract with it and their employees, whenever and wherever necessary, for the purposes above set forth.

Said temporary construction easement shall commence on <u>APRIL 1, 2010</u>, and shall cease and terminate on <u>MARCH 31, 2012</u>.

By

Dated November 10, 2009



(LACFCD)

By

ATTEST: SACHI A. HAMAI, Executive Officer of the Board of Supervisors of the County of Los Angeles

Deputy

LOS ANGELES COUNTY FLOOD CONTROL DISTRICT, a body corporate and politic

Chairman, Board of Supervisors of the Los Angeles County Flood Control District

File with: LOS ANGELES RIVER 370 Also Affects Parcel 1900 19-RW 4.2 S.D. 3 M0823002

DB:bw P:CONF:DB-TCEASELARIVER489 111708

Note: Acknowledgment form on reverse side.

STATE OF CALIFORNIA

) ss.

COUNTY OF LOS ANGELES

On January 6, 1987, the Board of Supervisors for the County of Los Angeles and ex officio the governing body of all other special assessment and taxing districts, agencies, and authorities for which said Board so acts adopted a resolution pursuant to Section 25103 of the Government Code that authorized the use of facsimile signatures of the Chairman of the Board on all papers, documents, or instruments requiring the Chairman's signature.

The undersigned hereby certifies that on this <u>10 H</u> day of <u>November</u>, 20<u>09</u>, the facsimile signature of <u>Don Knabe</u>, Chairman of the Board of Supervisors of the LOS ANGELES COUNTY FLOOD CONTROL DISTRICT, was affixed hereto as the official execution of this document. The undersigned further certifies that on this date a copy of the document was delivered to the Chairman of the Board of Supervisors of the LOS ANGELES COUNTY FLOOD CONTROL.

In witness whereof, I have also hereunto set my hand and affixed my official seal the day and year above written.



SACHI A. HAMAI, Executive Officer of the Board of Supervisors of the County of Los Angeles

Deputy

(LACFCD-SEAL)

CERTIFICATE OF ACCEPTANCE

This is to certify that the interest in real property conveyed by the within deed or grant to the City of Los Angeles, a municipal corporation, is hereby accepted under the authority of the City Council of the City of Los Angeles, pursuant to Ordinance No. ______, approved ______, and the grantee consents to the recordation thereof by its duly authorized officer.

Dated

Ву_____

P:MPPUB\WORDPRO\TITLE\CONFIDENTIAL\ACKNOWLEDGMENTS\FLODFAX2 W CITY OF LA ACCEPT.2.DOC

FILE WITH: LOS ANGELES RIVER 370 ALSO AFFECTS: Parcel No. 1900 19-RW 4.2

A.P.N-2136-017-903 (POR.)

EXHIBIT "A" LEGAL DESCRIPTION

PARCEL NO. 2-TC (TEMPORARY CONSTRUCTION EASEMENT):

T.G. 530 (D6) I.M 174-097 S.D. 3 M0823002

THAT PORTION OF LOT 900, OF TRACT NO. 1000 AS SHOWN ON MAP RECORDED IN BOOK 19 PAGES 1 TO 34, INCLUSIVE, OF MAPS, IN THE OFFICE OF THE REGISTRAR-RECORDER/COUNTY CLERK OF THE COUNTY OF LOS ANGELES, DESCRIBED AS FOLLOWS:

COMMENCING AT THE CENTER LINE INTERSECTION OF MASON AVENUE (84 FEET WIDE) WITH VANOWEN STREET (67 FEET WIDE) AS SHOWN ON MAP OF TRACT NO. 13905 RECORDED IN BOOK 551 PAGES 27-29 INCLUSIVE OF SAID MAPS; THENCE S89°46'37" E 258.09 FEET ALONG THE CENTER LINE OF VANOWEN STREET TO A POINT ON THE SOUTHWESTERLY RIGHT OF WAY LINE OF THE LOS ANGELES RIVER (200 FEET WIDE), SAID POINT BEING ON A CURVE CONCAVE SOUTHWESTERLY AND HAVING A RADIUS OF 1900.00 FEET, A RADIAL LINE TO SAID POINT BEARS N39°34'02"E; THENCE SOUTHEASTERLYALONG SAID RIGHT OF WAY LINE AND SAID CURVE, AN ARC LENGTH OF 8.48 FEET THROUGH A CENTRAL ANGLE OF 0°15'21" TO A POINT A RADIAL LINE TO SAID POINT BEARS N39°49'23"E; THENCE CONTINUING ALONG SAID RIGHT OF WAY LINE S50°10'37"E 59.00 FEET TO A POINT ON A LINE WHICH IS PARALLEL WITH AND DISTANT SOUTHERLY 1.00 FOOT OF THE SOUTHERLY LINE OF VANOWEN STREET SAID POINT ALSO BEING THE TRUE POINT OF BEGINNING; THENCE CONTINUING SOUTHEASTERLY ALONG SAID RIGHT OF WAY LINE OF THE LOS ANGELES RIVER, S50°10'37"E 15.69 FEET TO A POINT ON A LINE WHICH IS PARALLEL WITH AND DISTANT SOUTHERLY 11.00 FEET OF SAID SOUTHERLY LINE; THENCE S89°46'37"E 334.78 FEET ALONG LAST MENTIONED PARALLEL LINE TO A POINT ON THE NORTHEASTERLY LINE OF PARCEL NO. 1900 AS RECORDED IN INSTRUMENT NO. 4230, BOOK D169 PAGES 241-245, OFFICIAL RECORDS IN THE OFFICE OF SAID REGISTRAR-RECORDER/COUNTY CLERK; THENCE N27°23'18"W 11.29 FEET ALONG SAID NORTHEASTERLY LINE TO THE FIRST MENTIONED PARALLEL LINE: THENCE ALONG AFORE SAID PARALLEL LINE N89°46'37"W 138.42 FEET: THENCE S44°13'36"W 10.28 FEET; THENCE N50°10'37"W 11.60 FEET; THENCE ALONG AFORE SAID PARALLEL LINE N89°46'37"W 76.58 FEET; THENCE S44°13'36"W 10.28 FEET; THENCE N50°10'37"W 11.60 FEET; THENCE ALONG AFORE SAID PARALLEL LINE N89°46'37"W 94.47 FEET TO A POINT ON SAID SOUTHWESTERLY RIGHT OF WAY LINE OF THE LOS ANGELES RIVER AND THE TRUE POINT OF BEGINNING.

CONTAINS: 3,263 SQUARE FEET. EXHIBIT "B" IS ATTACHED HERETO MADE A PART OF.

NOTES:

1. THE BASIS OF BEARINGS FOR THIS LEGAL DESCRIPTION IS THE CALIFORNIA STATE PLANE COORDINATE SYSTEM ZONE 5, NAD '83 (NORTH AMERICAN DATUM 1983) AS ESTABLISHED FROM A HORIZONTAL CONTROL NETWORK BASED ON NGS POINT EW 2249 (1995.00) AND NGS POINT EW 9597 (1995.00). THE BEARING OF N89°59'12"E AS SHOWN AS THE CENTERLINE OF VANOWEN STREET ON TRACT NO. 13905 IS NOW NOTED AS N89°46'37"W FOR PURPOSES OF THIS LEGAL DESCRIPTION.


2. THIS LEGAL DESCRIPTION WAS NOT PREPARED FOR ANY PURPOSE THAT WOULD BE IN VIOLATION OF THE STATE OF CALIFORNIA SUBDIVISION MAP ACT OR LOCAL ORDINANCES OF THE GOVERNING BODY HAVING JURISDICTION. PREPARED BY:

Wagnel mell.

STEPHANIE A. WAGNER, P.L.S. 5752

\$ 2008





ORIGINAL

RECORDING REQUESTED BY AND MAIL TO:

City of Los Angeles Bureau of Engineering Bridge Improvement Program 221 North Figueroa Street, No. 350 Los Angeles, CA 90012-4399 Attention Wenn Chyn

THIS DOCUMENT IS EXEMPT FROM DOCUMENTARY TRANSFER TAX PURSUANT TO SECTION 11922 OF THE REVENUE & TAXATION CODE.

THIS DOCUMENT IS EXEMPT FROM RECORDING FEES PURSUANT TO SECTION 27383 OF THE GOVERNMENT CODE.

Space Above This Line Reserved for Recorder's Use

Assessor's Identification Number: 2136-017-903 (Portion)

EASEMENT

For a valuable consideration, receipt of which is hereby acknowledged, the LOS ANGELES COUNTY FLOOD CONTROL DISTRICT, a body corporate and politic (hereinafter referred to as DISTRICT), does hereby grant to the CITY OF LOS ANGELES, a municipal corporation (hereinafter referred to as CITY), an easement for road and highway purposes in, on, over, and across the real property in the City of Los Angeles, County of Los Angeles, State of California, described in Exhibit A, and shown on and delineated on Exhibit B, both attached hereto and by this reference made a part hereof.

Subject to all matters of record and to the following reservation and conditions, which CITY, by the acceptance of this Easement and/or the exercise of any of the rights granted herein, agrees to keep and perform, viz:

- 1. DISTRICT reserves the paramount right to use said land for flood control purposes.
- 2. CITY agrees that it will not perform or arrange for the performance of any construction or reconstruction work in, on, over, and across the land herein described, until the plans and specifications for such construction or reconstruction work shall have first been submitted to and been approved in writing by the Chief Engineer of the Los Angeles County Flood Control District. Such approval by DISTRICT shall not be interpreted or inferred as an endorsement or approval as to the design, accuracy, correctness, or authenticity of the information shown on the submitted plans and specifications. Furthermore, such approval cannot be relied upon for any other purpose or by any third party for any reason whatsoever. DISTRICT does not accept ownership or responsibility for the improvements.

File with:LOS ANGELES RIVER 370Also Affects Parcel 190019-RW 4.2S.D. 3M0823002

- 3. CITY agrees that it will indemnify and save harmless DISTRICT, its officers, agents and/or employees, from any and all liability, loss, or damage to which DISTRICT, its officers, agents and/or employees may be subjected as the result of any act or omission by CITY, its officers, agents, or employees, arising out of the exercise by CITY, its officers, agents, or employees of any of the rights granted to it by this Easement document.
- It is expressly understood that DISTRICT will not be called upon to construct, repair, maintain, or reconstruct any structure or improvement to be erected or constructed pursuant to this Easement document.
- 5. The provisions and agreements contained in this Easement document shall be binding upon CITY, its successors, and assigns.

To the extent any lawful assessment be levied pertaining to the area to which this easement applies and to the extent that the assessment is based on the structures and improvements being constructed under the authority of this easement and provided further that the assessment be levied following CITY's exercise of these easement rights to construct such structures and improvements, CITY agrees to pay on behalf of DISTRICT, that part of any such assessment levied against DISTRICT, which is based on the value contributed to that area by CITY's said improvements.

November 10,2009 Dated



LOS ANGELES COUNTY FLOOD CONTROL DISTRICT, a body corporate arc politic

By___

Chairman, Board of Supervisors of the Los Angeles County Flood Control District

(LACFCD-SEAL)

ATTEST:

SACHI A. HAMAI, Executive Officer of the Board of Supervisors of the County of Los Angeles

By Deputy

DB:bw P:CONF:DB-EASELARIVER370 111708

NOTE: Acknowledgment form on reverse side.

STATE OF CALIFORNIA

) ss.

COUNTY OF LOS ANGELES

On January 6, 1987, the Board of Supervisors for the County of Los Angeles and ex officio the governing body of all other special assessment and taxing districts, agencies, and authorities for which said Board so acts adopted a resolution pursuant to Section 25103 of the Government Code that authorized the use of facsimile signatures of the Chairman of the Board on all papers, documents, or instruments requiring the Chairman's signature.

The undersigned hereby certifies that on this <u>10th</u> day of <u>November</u>, 20<u>09</u>, the facsimile signature of <u>Don Knabe</u>, Chairman of the Board of Supervisors of the LOS ANGELES COUNTY FLOOD CONTROL DISTRICT, was affixed hereto as the official execution of this document. The undersigned further certifies that on this date a copy of the document was delivered to the Chairman of the Board of Supervisors of the LOS ANGELES COUNTY FLOOD CONTROL.

In witness whereof, I have also hereunto set my hand and affixed my official seal the day and year above written.



SACHI A. HAMAI, Executive Officer of the Board of Supervisors of the County of Los Angeles

Deputy

(LACFCD-SEAL)

APPROVED AS TO FORM:

ROBERT E. KALUNIAN Acting County Counsel

Bv Deputy

APPROVED as to title and execution,

DEPARTMENT OF PUBLIC WORKS Mapping & Property Management Division

20

Supervising Title Examiner

By

CERTIFICATE OF ACCEPTANCE

This is to certify that the interest in real property conveyed by the within deed or grant to the City of Los Angeles, a municipal corporation, is hereby accepted under the authority of the City Council of the City of Los Angeles, pursuant to Ordinance No. ______, approved______, and the grantee consents to the recordation thereof by its duly authorized officer.

Dated_

Ву _____

P:\mppub\Wordpro\Title\Confidential\ACKNOWLEDGMENTS\FLODFAX2 W CITY OF LA ACCEPT.2.doc

T.G. 530 (D6)

EXHIBIT "A" LEGAL DESCRIPTION

I.M 174-097

S.D. 3 M0823002

PARCEL NO. 2-A (EASEMENT FOR ROAD AND HIGHWAY PURPOSES):

THAT PORTION OF LOT 900, OF TRACT NO. 1000 AS SHOWN ON MAP RECORDED IN BOOK 19 PAGES 1 TO 34, INCLUSIVE, OF MAPS, IN THE OFFICE OF THE REGISTRAR-RECORDER/COUNTY CLERK OF THE COUNTY OF LOS ANGELES, DESCRIBED AS FOLLOWS:

COMMENCING AT THE CENTER LINE INTERSECTION OF MASON AVENUE (84 FEET WIDE) WITH VANOWEN STREET (67 FEET WIDE) AS SHOWN ON MAP OF TRACT NO. 13905 RECORDED IN BOOK 551 PAGES 27-29 INCLUSIVE OF SAID MAPS; THENCE S89°46'37" 258.09 FEET ALONG THE CENTER LINE OF VANOWEN STREET TO A POINT ON THE SOUTHWESTERLY RIGHT OF WAY OF LOS ANGELES RIVER (200 FEET WIDE), SAID POINT BEING ON A CURVE CONCAVE SOUTHWESTERLY AND HAVING A RADIUS OF 1900.00 FEET, A RADIAL LINE TO SAID POINT BEARS N39°34'02"E; THENCE SOUTHEASTERLYALONG SAID RIGHT OF WAY LINE AND SAID CURVE, AN ARC LENGTH OF 8.48 FEET THROUGH A CENTRAL ANGLE OF 0°15'21" TO A POINT, A RADIAL LINE TO SAID POINT BEARS N39°49'23"E; THENCE S50°10'37"E 57.43 FEET TO A POINT ON THE SOUTHERLY LINE OF THAT PORTION OF LAND DESCRIBED IN PART (E) IN THE DEED TO THE CITY OF LOS ANGELES, AN EASEMENT FOR PUBLIC STREET PURPOSES RECORDED APRIL 4, 1964 AS INSTRUMENT NO. 6279, BOOK D 2447, PAGE 874 OF OFFICIAL RECORDS IN THE OFFICE OF SAID REGISTRAR-RECORDER/COUNTY CLERK, SAID LAST-MENTIONED POINT BEING THE TRUE POINT OF BEGINNING; THENCE S89°46'37"E 317.22 FEET ALONG SAID SOUTHERLY LINE TO A POINT ON THE NORTHEASTERLY RIGHT OF WAY OF THE LOS ANGELES RIVER, SAID POINT BEING ON A CURVE CONCAVE NORTHEASTERLY AND HAVING A RADIUS OF 1900.00 FEET, A RADIAL LINE TO SAID POINT BEARS \$37°03'54"W; THENCE ALONG SAID NORTHEASTERLY RIGHT OF WAY LINE AND SAID CURVE, AN ARC LENGTH OF 1.68 FEET THROUGH A CENTRAL ANGLE OF 00°03'02" TO A POINT ON A LINE WHICH IS PARALLEL WITH AND DISTANT SOUTHERLY 1.00 FOOT FROM THE SOUTHERLY LINE OF VANOWEN STREET, A RADIAL LINE TO SAID POINT BEARS S37°00'52"W; THENCE ALONG SAID PARALLEL LINE N89°46'37"W 114.13 FEET; THENCE S44°13'36"W 10.28 FEET; THENCE N50°10'37"W 11.60 FEET; THENCE ALONG SAID PARALLEL LINE N89°46'37"W 76.58 FEET; THENCE S44°13'36"W 10.28 FEET; THENCE N50°10'37"W 11.60 FEET; THENCE ALONG SAID PARALLEL LINE N89°46'37"W 94.47 FEET TO THE SOUTHWESTERLY RIGHT OF WAY LINE OF THE LOS ANGELES RIVER; THENCE ALONG SAID SOUTHWESTERLY LINE N50°10'37"W 1.57 FEET TO THE TRUE POINT OF BEGINNING.

CONTAINS: 436 SQUARE FEET. EXHIBIT "B" IS ATTACHED HERE TO MADE A PART OF.

NOTES:

1. THE BASIS OF BEARINGS FOR THIS LEGAL DESCRIPTION IS THE CALIFORNIA STATE PLANE COORDINATE SYSTEM ZONE 5, NAD '83 (NORTH AMERICAN DATUM 1983) AS ESTABLISHED FROM A HORIZONTAL CONTROL NETWORK BASED ON NGS POINT EW 2249 (1995.00) AND NGS POINT EW 9597 (1995.00). THE BEARING OF N89°59'12"E AS SHOWN AS THE CENTERLINE OF VANOWEN STREET ON TRACT NO. 13905 IS NOW NOTED AS N89°46'37"W FOR PURPOSES OF THIS LEGAL DESCRIPTION.

2. THIS LEGAL DESCRIPTION WAS NOT PREPARED FOR ANY PURPOSE THAT WOULD BE IN VIOLATION OF THE STATE OF CALIFORNIA SUBDIVISION MAP ACT OR LOCAL AND SUBJECTION.

PREPARED BY: hanie a. Ulagnel Hu STEPHANIE A. WAGNER, P.L.S. 5752 2008





ORIGINAL

RECORDING REQUESTED BY AND MAIL TO:

City of Los Angeles Bureau of Engineering Bridge Improvement Program 221 North Figueroa Street, No. 350 Los Angeles, CA 90012-4399 Attention Wenn Chyn

THIS DOCUMENT IS EXEMPT FROM DOCUMENTARY TRANSFER TAX PURSUANT TO SECTION 11922 OF THE REVENUE & TAXATION CODE.

Space Above This Line Reserved for Recorder's Use

THIS DOCUMENT IS EXEMPT FROM RECORDING FEES PURSUANT TO SECTION 27383 OF THE GOVERNMENT CODE.

Assessor's Identification Number: 2136-015-903 (Portion)

TEMPORARY CONSTRUCTION EASEMENT

For a valuable consideration, receipt of which is hereby acknowledged, the LOS ANGELES COUNTY FLOOD CONTROL DISTRICT, a body corporate and politic, does hereby grant to the CITY OF LOS ANGELES, a municipal corporation (hereinafter referred to as CITY), a temporary construction easement in, on, over, and across the real property in the City of Los Angeles, County of Los Angeles, State of California, described in Exhibit A, and shown on and delineated on Exhibit B, both attached hereto and by this reference made a part hereof.

Together with the further right to enter upon and to pass and repass over and along said easement and right of way and to deposit tools, implements, and other materials thereon by said CITY, its officers, agents, and employees, and by persons under contract with it and their employees, whenever and wherever necessary, for the purposes above set forth.

Said temporary construction	easement shall commence on	APRIL 1, 2010,
and shall cease and terminate on	MARCH 31, 2012.	2

By

November 10,2009 Dated



(LACFCD)

ATTEST: SACHI A. HAMAI, Executive Officer of the Board of Supervisors of the County of Los Angeles

Deputy

LOS ANGELES COUNTY FLOOD CONTROL DISTRICT, A body corporate are politic

Chairman, Board of Supervisors of the Los Angeles County Flood Control District

File with: LOS ANGEL	ES RIVER 489
19-RW 3.2	
S.D. 3	M0823002

DB:bw P:CONF:DB-TCEASELARIVER489 111708

Note: Acknowledgment form on reverse side.

STATE OF CALIFORNIA

) ss.

COUNTY OF LOS ANGELES

On January 6, 1987, the Board of Supervisors for the County of Los Angeles and ex officio the governing body of all other special assessment and taxing districts, agencies, and authorities for which said Board so acts adopted a resolution pursuant to Section 25103 of the Government Code that authorized the use of facsimile signatures of the Chairman of the Board on all papers, documents, or instruments requiring the Chairman's signature.

The undersigned hereby certifies that on this 10th day of <u>November</u>, 2009, the facsimile signature of <u>Don Knabe</u>, Chairman of the Board of Supervisors of the LOS ANGELES COUNTY FLOOD CONTROL DISTRICT, was affixed hereto as the official execution of this document. The undersigned further certifies that on this date a copy of the document was delivered to the Chairman of the Board of Supervisors of the LOS ANGELES COUNTY FLOOD CONTROL DISTRICT.

In witness whereof, I have also hereunto set my hand and affixed my official seal the day and year above written.



SACHI A. HAMAI, Executive Officer of the Board of Supervisors of the County of Los Angeles

Deputy

(LACFCD-SEAL)

APPROVED AS TO FORM:

	RT E. KALUNIAN County Counsel	
зу	Deputy	
APPR	OVED as to title and execution,	1
	, 20	
	RTMENT OF PUBLIC WORKS ng & Property Management Division	
Superv	vising Title Examiner	
By		

CERTIFICATE OF ACCEPTANCE

This is to certify that the interest in real property conveyed by the within deed or grant to the City of Los Angeles, a municipal corporation, is hereby accepted under the authority of the City Council of the City of Los Angeles, pursuant to Ordinance No. ______, approved ______, and the grantee consents to the recordation thereof by its duly authorized officer.

Dated_

Ву _____

P:\mppub\Wordpro\Title\Confidential\ACKNOWLEDGMENTS\FLODFAX2 W CITY OF LA ACCEPT.2.doc

FILE WITH: LOS ANGELES RIVER 489 19-RW 3. 2 A.P.N- 2136-015-903 (POR.)

EXHIBIT "A" LEGAL DESCRIPTION

T.G. 530 (D6)

No. 5752 XP. 12/31/09

I.M 174-097 S.D. 3 M0823002

PARCEL NO. 1-TC (TEMPORARY CONSTRUCTION EASEMENT):

THAT PORTION OF LOT 889, OF TRACT NO. 1000 AS SHOWN ON MAP RECORDED IN BOOK 19 PAGES 1 TO 34, INCLUSIVE, OF MAPS, IN THE OFFICE OF THE REGISTRAR-RECORDER/COUNTY CLERK OF THE COUNTY OF LOS ANGELES, STATE OF CALIFORNIA, DESCRIBED AS FOLLOWS:

COMMENCING AT THE CENTER LINE INTERSECTION OF MASON AVENUE WITH VANOWEN STREET AS SHOWN ON MAP OF TRACT NO. 18162 RECORDED IN BOOK 473 PAGES 3 AND 4 OF SAID MAPS; THENCE S89°46'37"E 258.09 FEET ALONG THE CENTER LINE OF VANOWEN STREET TO A POINT ON THE SOUTHWESTERLY RIGHT OF WAY OF THE LOS ANGELES RIVER (200 FEET WIDE), SAID POINT ALSO BEING ON A CURVE CONCAVE SOUTHWESTERLY AND HAVING A RADIUS OF 1900.00 FEET, A RADIAL LINE TO SAID POINT BEARS N39°34'02"E; THENCE NORTHWESTERLY ALONG SAID RIGHT OF WAY LINE AND SAID CURVE, AN ARC LENGTH OF 73.52 FEET THROUGH A CENTRAL ANGLE OF 2°13'01" TO A POINT ON A LINE WHICH IS PARALLEL WITH AND DISTANT NORTHERLY 3.5 FEET FROM THE NORTHERLY LINE OF THAT PORTION OF LAND DESCRIBED IN PART (C) IN THE DEED TO THE CITY OF LOS ANGELES. AN EASEMENT FOR PUBLIC STREET PURPOSES RECORDED APRIL 4, 1964 AS INSTRUMENT NO. 6279, BOOK D2447, PAGE 874, OFFICIAL RECORDS, IN THE OFFICE OF SAID REGISTRAR-RECORDER/COUNTY CLERK, SAID POINT ALSO BEING THE TRUE POINT OF BEGINNING, A RADIAL LINE TO SAID POINT BEARS N37°21'01"E; THENCE S89°46'37"E 106.27 FEET ALONG SAID PARALLEL LINE: THENCE N50°10'37"W 41.94 FEET; THENCE N39°49'23"E 9.00 FEET; THENCE S50°10'37"E 48.50 FEET; THENCE N53°55'38"E 3.87 FEET; THENCE S50°10'37"E 7.91 FEET; THENCE S89°46'37"E 72.66 FEET ALONG SAID PARALLEL LINE; THENCE N50°10'37"W 41.94 FEET; THENCE N39°49'23"E 9.00 FEET: THENCE S50°10'37"E 48.50 FEET; THENCE N53°55'38"E 3.87 FEET; THENCE S50°10'37"E 7.91 FEET; THENCE S89°46'37"E 97.61 FEET ALONG SAID PARALLEL LINE TO THE NORTHEASTERLY RIGHT OF WAY OF THE LOS ANGELES RIVER; THENCE ALONG SAID NORTHEASTERLY RIGHT OF WAY LINE N50°10'37"W 15.69 FEET TO A LINE PARALLEL WITH AND DISTANT 13.50 FEET NORTHERLY FROM SAID NORTHERLY LINE; THENCE N89°46'37"W 94.86 FEET ALONG LAST SAID PARALLEL LINE; THENCE N50°10'37"W 62.75 FEET; THENCE N89°46'37"W 31.38 FEET; THENCE S50°10'37"E 62.75 FEET; THENCE N89°46'37"W 61.28 FEET; THENCE N50°10'37"W 62.75 FEET; THENCE N89°46'37"W 31.38 FEET; THENCE S50°10'37"E 62.75 FEET; THENCE N89°46'37"W 98.88 FEET TO THE SOUTHWESTERLY RIGHT OF WAY LINE OF THE LOS ANGELES RIVER, SAID POINT ALSO BEING ON A CURVE CONCAVE SOUTHWESTERLY AND HAVING A RADIUS OF 1900.00 FEET, A RADIAL LINE TO SAID POINT BEARS N36°50'51"E; THENCE SOUTHEASTERLY ALONG SAID SOUTHWESTERLY RIGHT OF WAY LINE AN ARC LENGTH OF 16.67 FEET THROUGH A CENTRAL ANGLE OF 0°30'10" TO THE TRUE POINT OF BEGINNING.

CONTAINS: 4,783 SQUARE FEET. EXHIBIT "B" IS ATTACHED HERETO AND MADE A PART OF.

NOTES:

1. THE BASIS OF BEARINGS FOR THIS LEGAL DESCRIPTION IS THE CALIFORNIA STATE PLANE COORDINATE SYSTEM ZONE 5, NAD '83 (NORTH AMERICAN DATUM 1983) AS ESTABLISHED FROM A HORIZONTAL CONTROL NETWORK BASED ON NGS POINT EW 2249 (1995.00) AND NGS POINT EW 9597 (1995.00). THE BEARING OF N89°59'00"E AS SHOWN AS THE CENTERLINE OF VANOWEN STREET ON TRACT NO. 18162 IS NOW NOTED AS N89°46'37"W FOR PURPOSES OF THIS LEGAL DESCRIPTION.

2. THIS LEGAL DESCRIPTION WAS NOT PREPARED FOR ANY PURPOSE THAT VIOLATION OF THE STATE OF CALIFORNIA SUBDIVISION MAP ACT OR LOCAL THE GOVERNING BODY HAVING JURISDICTION.

PREPARED BY: Alephanie a. Wagnel STEPHANIE A. WAGNER, P.L.S. 5752 Ungust 4, 2008 DATE

ENGERT "A" LES LERISCHERDS

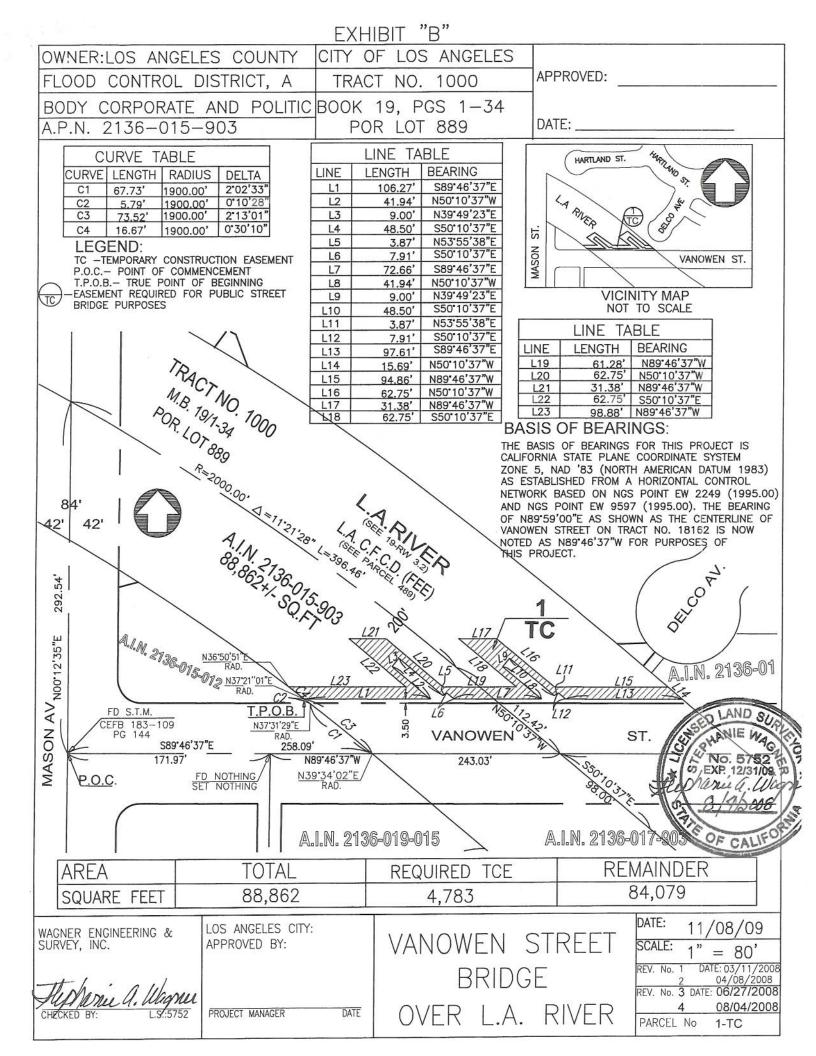
A PARAMENTAL AND A PROPERTY AND A


alata aktor ber 16. Letti niku 14. aitaan 1999 ar. 1699 ar 2010 ole 1990 atti 1900 ole ole 1910 atti 1920. Atti alti alti atti 1930 ili ole aktor 184 filli, di Pop atti di Pop atti di Cherkania (Califonde) (Sussi'') Atti signi fillio (Califonde) atti alti 1930 atti di Califonde (Califonde) atti atti 1910 anti 1920 a

natel a patak akteur patri dan "e Der Sone "etsehedi. In die Neuser unter som her i

1245 肖像 그렇지 말 그 그 않게 말 하는데 데 같은 지않는지 않고 않아요? 그는 말 말 하는 않는 것 같이 많이 나라.

1.11





ORIGINAL

RECORDING REQUESTED BY AND MAIL TO:

City of Los Angeles Bureau of Engineering Bridge Improvement Program 221 North Figueroa Street, No. 350 Los Angeles, CA 90012-4399 Attention Wenn Chyn

THIS DOCUMENT IS EXEMPT FROM DOCUMENTARY TRANSFER TAX PURSUANT TO SECTION 11922 OF THE REVENUE & TAXATION CODE

THIS DOCUMENT IS EXEMPT FROM RECORDING FEES PURSUANT TO SECTION 27383 OF THE GOVERNMENT CODE

Space Above This Line Reserved for Recorder's Use

Assessor's Identification Number: 2136-015-903 (Portion)

EASEMENT

For a valuable consideration, receipt of which is hereby acknowledged, the LOS ANGELES COUNTY FLOOD CONTROL DISTRICT, a body corporate and politic (hereinafter referred to as DISTRICT), does hereby grant to the CITY OF LOS ANGELES, a municipal corporation (hereinafter referred to as CITY), an easement for road and highway purposes in, on, over, and across the real property in the City of Los Angeles, County of Los Angeles, State of California, described in Exhibit A, and shown on and delineated on Exhibit B, both attached hereto and by this reference made a part hereof.

Subject to all matters of record and to the following reservation and conditions, which CITY, by the acceptance of this Easement and/or the exercise of any of the rights granted herein, agrees to keep and perform, viz:

- 1. DISTRICT reserves the paramount right to use said land for flood control purposes.
- 2. CITY agrees that it will not perform or arrange for the performance of any construction or reconstruction work in, on, over, and across the land herein described, until the plans and specifications for such construction or reconstruction work shall have first been submitted to and been approved in writing by the Chief Engineer of the Los Angeles County Flood Control District. Such approval by DISTRICT shall not be interpreted or inferred as an endorsement or approval as to the design, accuracy, correctness, or authenticity of the information shown on the submitted plans and specifications. Furthermore, such approval cannot be relied upon for any other purpose or by any third party for any reason whatsoever. DISTRICT does not accept ownership or responsibility for the improvements.

File with: LOS ANGELES RIVER 489 19-RW 3.2 S.D. 3 M0823002

- 3. CITY agrees that it will indemnify and save harmless DISTRICT, its officers, agents and/or employees, from any and all liability, loss, or damage to which DISTRICT, its officers, agents and/or employees may be subjected as the result of any act or omission by CITY, its officers, agents, or employees, arising out of the exercise by CITY, its officers, agents, or employees of any of the rights granted to it by this Easement document.
- It is expressly understood that DISTRICT will not be called upon to construct, repair, maintain, or reconstruct any structure or improvement to be erected or constructed pursuant to this Easement document.
- 5. The provisions and agreements contained in this Easement document shall be binding upon CITY, its successors, and assigns.

To the extent any lawful assessment be levied pertaining to the area to which this easement applies and to the extent that the assessment is based on the structures and improvements being constructed under the authority of this easement and provided further that the assessment be levied following CITY's exercise of these easement rights to construct such structures and improvements, CITY agrees to pay on behalf of DISTRICT that part of any such assessment levied against DISTRICT, which is based on the value contributed to that area by CITY's said improvements.

November 10,2009 Dated



LOS ANGELES COONTY FLOOD CONTROL DISTRICT, a body corporate and politic

By

Chairman, Board of Supervisors of the Los Angeles County Flood Control District

(LACFCD-SEAL)

ATTEST:

SACHI A. HAMAI, Executive Officer of the Board of Supervisors of the County of Los Angeles //

By Deputy

DB:bw p:conf:db-easelariver489 111708

STATE OF CALIFORNIA

)) ss.

COUNTY OF LOS ANGELES

On January 6, 1987, the Board of Supervisors for the County of Los Angeles and ex officio the governing body of all other special assessment and taxing districts, agencies, and authorities for which said Board so acts adopted a resolution pursuant to Section 25103 of the Government Code that authorized the use of facsimile signatures of the Chairman of the Board on all papers, documents, or instruments requiring the Chairman's signature.

The undersigned hereby certifies that on this 10 Hz day of 10 Hz, 20 0^{4} , the facsimile signature of 20 Hz by 10 Hz day of 10 Hz day of 10 Hz, 20 0^{4} , the facsimile signature of 20 Hz by 10 Hz day of $10 \text$

In witness whereof, I have also hereunto set my hand and affixed my official seal the day and year above written.



SACHI A. HAMAI, Executive Officer of the Board of Supervisors of the County of Los Angeles

(LACFCD-SEAL)

APPROVED AS TO FORM:

y Alluck	UL Mone
	Deputy
APPROVED as to	o title and execution,
	, 20
	, 20 F PUBLIC WORKS rty Management Division

CERTIFICATE OF ACCEPTANCE

This is to certify that the interest in real property conveyed by the within deed or grant to the City of Los Angeles, a municipal corporation, is hereby accepted under the authority of the City Council of the City of Los Angeles, pursuant to Ordinance No. ______, approved ______, and the grantee consents to the recordation thereof by its duly authorized officer.

Dated_

By ____

P:\mppub\Wordpro\Title\Confidential\ACKNOWLEDGMENTS\FLODFAX2 W CITY OF LA ACCEPT.2.doc

A.P.N-2136-015-903 (POR.)

EXHIBIT "A" LEGAL DESCRIPTION

T.G. 530 (D6) I.M 174-097 S.D. 3 M0823002

PARCEL NO. 1-A (EASEMENT FOR ROAD AND HIGHWAY PURPOSES):

THAT PORTION OF LOT 889, OF TRACT NO. 1000 AS SHOWN ON MAP RECORDED IN BOOK 19 PAGES 1 TO 34, INCLUSIVE, OF MAPS, IN THE OFFICE OF THE REGISTRAR-RECORDED/COUNTY CLERK OF THE COUNTY OF LOS ANGELES, DESCRIBED AS FOLLOWS:

COMMENCING AT THE CENTER LINE INTERSECTION OF MASON AVENUE WITH VANOWEN STREET AS SHOWN ON MAP OF TRACT NO. 18162 RECORDED IN BOOK 473 PAGES 3 AND 4 OF SAID MAPS; THENCE S89°46'37" E 258.09 FEET ALONG THE CENTER LINE OF VANOWEN STREET TO A POINT ON THE SOUTHWESTERLY RIGHT OF WAY OF THE LOS ANGELES RIVER (200 FEET WIDE), SAID POINT ALSO BEING ON A CURVE CONCAVE SOUTHWESTERLY AND HAVING A RADIUS OF 1900.00 FEET, A RADIAL LINE TO SAID POINT BEARS N39°34'02"E; THENCE NORTHWESTERLY ALONG SAID RIGHT OF WAY LINE AND SAID CURVE AN ARC LENGTH OF 73.52 FEET THROUGH A CENTRAL ANGLE OF 2°13'01" TO A POINT ON A LINE WHICH IS PARALLEL WITH AND DISTANT NORTHERLY 3.5 FEET FROM THE NORTHERLY LINE OF THAT PORTION OF LAND DESCRIBED IN PART (C) IN THE DEED TO THE CITY OF LOS ANGELES, AN EASEMENT FOR PUBLIC STREET PURPOSES RECORDED APRIL 4, 1964 AS INSTRUMENT NO. 6279, BOOK D2447, PAGE 874 OFFICIAL RECORDS IN THE OFFICE OF THE REGISTRAR-RECORDER/COUNTY CLERK, SAID POINT ALSO BEING THE TRUE POINT OF BEGINNING, A RADIAL LINE TO SAID POINT BEARS N37°21'01"E; THENCE S89°46'37"E 106.27 FEET ALONG SAID PARALLEL LINE; THENCE N50°10'37"W 41.94 FEET; THENCE N39°49'23"E 9.00 FEET; THENCE S50°10'37"E 48.50 FEET; THENCE N53°55'38"E 3.87 FEET; THENCE S50°10'37"E 7.91 FEET; THENCE S89°46'37"E 72.66 FEET ALONG SAID PARALLEL LINE; THENCE N50°10'37"W 41.94 FEET; THENCE N39°49'23"E 9.00 FEET; THENCE S50°10'37"E 48.50 FEET; THENCE N53°55'38"E 3.87 FEET; THENCE S50°10'37"E 7.91 FEET; THENCE S89°46'37"E 97.61 FEET ALONG SAID PARALLEL LINE TO THE NORTHEASTERLY RIGHT OF WAY OF THE LOS ANGELES RIVER; THENCE ALONG SAID NORTHEASTERLY RIGHT OF WAY, S50°10'37"E 5.49 FEET TO SAID NORTHERLY LINE; THENCE N89°46'37"W 316.16 FEET ALONG SAID NORTHERLY LINE TO A POINT ON SAID SOUTHWESTERLY RIGHT OF WAY OF THE LOS ANGELES RIVER, SAID POINT BEING ON A CURVE CONCAVE SOUTHWESTERLY AND HAVING A RADIUS OF 1900.00 FEET, A RADIAL LINE TO SAID POINT BEARS N37°31'29"E; THENCE NORTHWESTERLY ALONG SAID RIGHT OF WAY LINE AND SAID CURVE AN ARC LENGTH OF 5.79 FEET THROUGH A CENTRAL ANGLE OF 0°10'28" TO THE TRUE POINT OF BEGINNING.

CONTAINS: 2,006 SQUARE FEET. EXHIBIT "B" IS ATTACHED HERETO AND MADE A PART OF.

NOTES:

1. THE BASIS OF BEARINGS FOR THIS LEGAL DESCRIPTION IS THE CALIFORNIA STATE PLANE COORDINATE SYSTEM ZONE 5, NAD '83 (NORTH AMERICAN DATUM 1983) AS ESTABLISHED FROM A HORIZONTAL CONTROL NETWORK BASED ON NGS POINT EW 2249 (1995.00) AND NGS POINT EW 9597 (1995.00). THE BEARING OF N89°59'00"E AS SHOWN AS THE CENTERLINE OF VANOWEN STREET ON TRACT NO. 18162 IS NOW NOTED AS N89°46'37"W FOR PURPOSES OF THIS LEGAL DESCRIPTION.

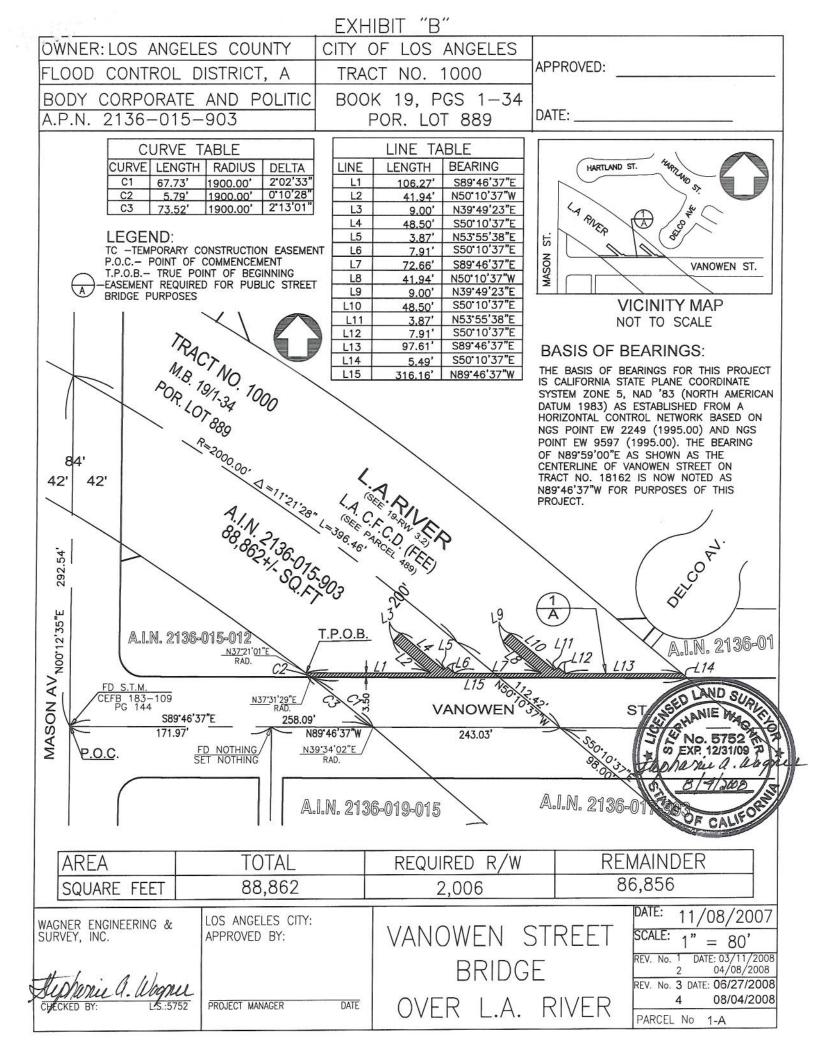
2. THIS LEGAL DESCRIPTION WAS NOT PREPARED FOR ANY PURPOSE THAT WOULD BE IN VIOLATION OF THE STATE OF CALIFORNIA SUBDIVISION MAP ACT OR LOCAL OPPENANCES OF THE GOVERNING BODY HAVING JURISDICTION.


PREPARED BY: Snamie a. Ubg STEPHANIE A. WAGNER, P.L.S. 5752 104000 4, 2008



a sa kangaré ne tel segn e general de la constante de la con







ORIGINAL

RECORDING REQUESTED BY AND MAIL TO:

City of Los Angeles Bureau of Engineering Bridge Improvement Program 221 North Figueroa Street, No. 350 Los Angeles, CA 90012-4399 Attention Wenn Chyn

THIS DOCUMENT IS EXEMPT FROM DOCUMENTARY TRANSFER TAX PURSUANT TO SECTION 11922 OF THE REVENUE & TAXATION CODE.

THIS DOCUMENT IS EXEMPT FROM RECORDING FEES PURSUANT TO SECTION 27383 OF THE GOVERNMENT CODE.

Space Above This Line Reserved for Recorder's Use

Assessor's Identification Numbers: 2134-016-900 (Portion) 2134-024-903 (Portion)

EASEMENT

For a valuable consideration, receipt of which is hereby acknowledged, the LOS ANGELES COUNTY FLOOD CONTROL DISTRICT, a body corporate and politic (hereinafter referred to as DISTRICT), does hereby grant to the CITY OF LOS ANGELES, a municipal corporation (hereinafter referred to as CITY), an easement for public street and bridge purposes in, on, over, and across the real property in the City of Los Angeles, County of Los Angeles, State of California, described in Exhibit A, and shown on and delineated on the map labeled Exhibit C as 1A, both attached hereto and by this reference made a part hereof.

Together with a temporary construction easement in, on, over, and across the real property in the City of Los Angeles, County of Los Angeles, State of California, described in Exhibit B attached hereto, and by this reference made a part hereof, and shown on and delineated on the map of said Exhibit C as 1TC.

Said temporary construction easement is granted for a period, which shall commence on $0^{1/2}$ 10/1 2010 and shall cease and terminate 24 months thereafter.

Also together with the further right to enter upon and to pass and repass over and along said easements and rights of way and to deposit tools, implements, and other materials thereon by said CITY, its officers, agents, and employees, and by persons under contract with it and their employees, whenever and wherever necessary for the purposes above set forth.

Subject to all matters of record and to the following reservation and conditions, which CITY by the acceptance of this Easement and/or the exercise of any of the rights granted herein, agrees to keep and perform, viz:

- 1. DISTRICT reserves the paramount right to use said land for flood control purposes.
- 2. CITY agrees that it will not perform or arrange for the performance of any construction or reconstruction work in, on, over, and across the herein-described land, until the plans and specifications for such construction or reconstruction work shall have first been submitted to and been approved in writing by the Chief Engineer of the Los Angeles County Flood Control District. Such approval by

DISTRICT shall not be interpreted or inferred as an endorsement or approval as to the design, accuracy, correctness, or authenticity of the information shown on the submitted plans and specifications. Furthermore, such approval cannot be relied upon for any other purpose or by any third party for any reason whatsoever. DISTRICT does not accept ownership or responsibility for the improvements.

- 3. CITY agrees that it shall indemnify and save harmless the DISTRICT, its officers, agents, and/or employees, from any and all liability, loss, or damage to which DISTRICT, its officers, agents, and employees may be subjected as the result of any act or omission by CITY, its officers, agents, or employees, arising out of the exercise by CITY, its officers, agents, or employees of any of the rights granted to it by this instrument.
- It is expressly understood that DISTRICT will not be called upon to construct, repair, maintain, or reconstruct any structure or improvement to be erected or constructed pursuant to this Easement.
- The provisions and agreements contained in this Easement shall be binding upon CITY, its successors, and assigns.

To the extent any lawful assessment be levied pertaining to the area to which this easement applies and to the extent that the assessment is based on the structures and improvements being constructed under the authority of this easement and provided further that the assessment be levied following CITY's exercise of these easement rights to construct such structures and improvements, CITY agrees to pay on behalf of DISTRICT that part of any such assessment levied against DISTRICT, which is based on the value contributed to that area by CITY's said improvements.

Dated November 10,2009	_					
ANTI PLOOD	LOS ANGELES a body corporat By Chairman, B Los Angeles	te and politication				
(LACFCD-SEAL)						
		File with:	LOS ANGEL	ES RIVER 368 els 369 and 1812		
ATTEST:				nd 19-RW 4.3		
SACHI A. HAMAI, Executive Officer			S.D. 3	M0823001		
of the Board of Supervisors		L				
of the County of Los Angeles		KR:bw-p:co	ONF:KR-EASELARIVI	ER 368 110408		
By Vaire Amara						
Deputy						
NOTE: Acknowledgment form on reverse side.						

STATE OF CALIFORNIA

COUNTY OF LOS ANGELES

On January 6, 1987, the Board of Supervisors for the County of Los Angeles and ex officio the governing body of all other special assessment and taxing districts, agencies, and authorities for which said Board so acts adopted a resolution pursuant to Section 25103 of the Government Code that authorized the use of facsimile signatures of the Chairman of the Board on all papers, documents, or instruments requiring the Chairman's signature.

SS.

The undersigned hereby certifies that on this 0 h day of November, 200^{4} , the facsimile signature of 0 knows, 0 have 0, 0 knows, 0 have 0

In witness whereof, I have also hereunto set my hand and affixed my official seal the day and year above written.



SACHI A. HAMAI, Executive Officer of the Board of Supervisors of the County of Los Angeles

Bv Deputy

(LACFCD-SEAL)

CERTIFICATE OF ACCEPTANCE

This is to certify that the interest in real property conveyed by the within deed or grant to the City of Los Angeles, a municipal corporation, is hereby accepted under the authority of the City Council of the City of Los Angeles, pursuant to Ordinance No. ______, approved ______, and the grantee consents to the recordation thereof by its duly authorized officer.

Dated_____

Ву_____

P:\mppub\Wordpro\Title\Confidential\ACKNOWLEDGMENTS\FLODFAX2 W CITY OF LA ACCEPT.2.doc

EXHIBIT A

LOS ANGELES RIVER 368

Also affects: Parcels Nos. 369 and 1812 19-RW 4.2 and 4.3 A.P.N. 2134-016-900 and 2134-024-903 (Pors.) T.G. 530 (E6) I.M. 174-097 S.D. 3 M0823001

LEGAL DESCRIPTION

(Easement for public street and bridge purposes)

Part A:

That portion of that certain 200-foot wide strip of land in Lot 898, Tract No. 1000, as shown on map recorded in Book 19, pages 1 to 34, inclusive, of Maps, in the office of the Registrar-Recorder/County Clerk of the County of Los Angeles, described as PARCEL NO. 368 in a Final Judgment, had in Superior Court Case No. 499539, a certified copy of which is recorded in Book 22493, page 108, of Official Records, in the office of said Registrar-Recorder/County Clerk, within a strip of land 28 feet wide, the westerly sideline of said last-mentioned strip of land being the westerly line of said Lot 898.

The sidelines of the above-described 28-foot wide strip of land shall be prolonged or shortened at the beginning and ending thereof so as to terminate in the northerly and southerly lines of said 200-foot wide strip of land, respectively.

Containing: 6,084± square feet

Part B:

That portion of that certain 200-foot wide strip of land in Lot 899, of abovementioned Tract No. 1000, described as PARCEL NO. 369 in a Final Judgment, had in above-mentioned Superior Court Case No. 499539, within a strip of land 28 feet wide, the easterly sideline of said last-mentioned strip of land being the easterly line of said Lot 899.

The sidelines of the last above-described 28-foot wide strip of land shall be prolonged or shortened at the beginning and ending thereof so as to terminate in the northerly and southerly lines of said 200-foot wide strip of land, respectively.

Containing: 6,085± square feet

10 110

All the original that contain parent of tany to the parent of tany.

and the set of the second second

EXHIBIT A

LOS ANGELES RIVER 368

Also affects: Parcel No. 369 19-RW 4.2 and 4.3 A.P.N. 2134-016-900 and 2134-024-903 (Pors.) T.G. 530 (E6) I.M. 174-097 S.D. 3 M0823001

LEGAL DESCRIPTION

(Temporary construction easement)

Part A:

That portion of that certain 200-foot wide strip of land in Lot 898, Tract No. 1000, as shown on map recorded in Book 19, pages 1 to 34, inclusive, of Maps, in the office of the Registrar-Recorder/County Clerk of the County of Los Angeles, described as PARCEL NO. 368 in a Final Judgment, had in Superior Court Case No. 499539, a certified copy of which is recorded in Book 22493, page 108, of Official Records, in the office of said Registrar-Recorder/County Clerk, within a strip of land 10 feet wide, the westerly sideline of said last-mentioned strip of land being the easterly line of the westerly 28 feet of said Lot 898.

The sidelines of the above-described 10-foot wide strip of land shall be prolonged or shortened at the beginning and ending thereof so as to terminate in the northerly and southerly lines of said 200-foot wide strip of land, respectively.

Containing: 2,171± square feet

Part B:

That portion of that certain 200-foot wide strip of land in Lot 899, of abovementioned Tract No. 1000, described as PARCEL NO. 369 in a Final Judgment, had in above-mentioned Superior Court Case No. 499539, within a strip of land 10 feet wide, the easterly sideline of said last-mentioned strip of land being the westerly line of the easterly 28 feet of said Lot 899.

The sidelines of the last above-described 10-foot wide strip of land shall be prolonged or shortened at the beginning and ending thereof so as to terminate in the northerly and southerly lines of said 200-foot wide strip of land, respectively.

Containing: 2,173± square feet

0.108

"tom porton of the top examplement 2004 and 300 and a land the prine 2 land the prine 2 in the second and the prine 2 in the second 200 and 200 and

Requiring of the following the subgradies of the weighted with a president of the president of the following a spectrological bills and filter constitutions of the light 200-back weight state of front in the scale and here tests where and weighted weighted weighted with the sources with the test of and of and of the

Bud materines of that assurementant 20-but vare when of land mod and any wolving state for fight and at the bulg daming manual op as 10 to divide (a 4-00 a 20 00) and In the created, 35 from at such in that at the ansking there. In we to technicate at the we seem the colline residence for text of usid for

Cristelining 1, Hill Equate field

The first provides the replicit of the second se

